TIER 3 CATEGORICAL EXCLUSION

ARDOT JOB NUMBER 040716 FAP NUMBER – STPF-0065(52) Massard Creek – Hwy. 22 (Widening & Reloc.) (Hwy. 255) (S) Route 255, Section 3 Route 253, Section 1 Sebastian County, Arkansas

Submitted Pursuant to 42 U.S.C. 4332(2) By the U.S. Department of Transportation Federal Highway Administration And the Arkansas Department of Transportation

> Prepared by Crafton Tull Associates Rogers, Arkansas

December 12, 2018

12/13/ Date of Approval

Randal Looney Environmental Coordinator Federal Highway Administration

Job Number 040716 Tier 3 Categorical Exclusion Page 1 of 3

The ARDOT Environmental Division reviewed the referenced project and has determined it falls within the definition of the Tier 3 Categorical Exclusion as defined by the ARDOT/FHWA Memorandum of Agreement on the processing of Categorical Exclusions.

The purpose of this project is to widen and relocate a portion of Hwy. 255 in Sebastian County, Arkansas. The project begins at the Massard Creek Bridge and follows Hwy. 255 eastward. Approximately 800 feet east of Painter Lane, the project will leave existing Hwy. 255 and connect to Frontier Road. The project will then follow Frontier Road east to the existing 5-lane section just west of Taylor Avenue as shown in Figure 1. Proposed project improvements in the 2.3-mile corridor include widening from an existing 2-lane highway to a 4-lane highway with a painted median. The project also includes an overlay of Hwy. 253 from existing Hwy. 255 north to Hwy. 22, and an overlay of existing Hwy. 255 from the end of the proposed widening on the existing route east to Hwy. 22.

Hwy. 255 is currently a 2-lane road with 12-foot wide paved travel lanes and 4-foot paved shoulders. Frontier Road has two 15-foot wide paved travel lanes and no shoulders. Existing right of way width varies, averaging 100 feet along Hwy. 255 and 120 feet along Frontier Road.

The proposed improvements and typical sections are described in Table 1. The first typical section is between the Massard Creek Bridge and Massard Road, and the second typical section is between Massard Road and the project terminus on Frontier Road. There is also a typical section for the overlay projects.

Roadway	Station	Description
Hwy. 255	100+00.00 to 112+00.00	Construction of four 11-foot travel lanes, curb and gutter, a 12-foot painted median, and 8-foot clear zones with transition to existing grade. Width of proposed right of way varies from 100 to 160 feet.
Hwy. 255/ Frontier Rd.	112+00.00 to 222+99.64	Construction of four 11-foot travel lanes, curb and gutter, a 12-foot painted median, two 4-foot bike lanes with 3 feet of green space and two 5-foot sidewalks. Width of proposed right of way varies from 120 to 210 feet.
Hwy. 253	0+11.00 to 43+18.55	Overlay of the existing road with two 11-foot travel lanes, no curb and gutter, with aggregate placed in transition from edge of pavement to the ditch profile.
Hwy. 255	3+93.88 to 60+35.46	Overlay of the existing road with two 11-foot travel lanes, no curb and gutter, with aggregate placed in transition from edge of pavement to the ditch profile.

Table 1: Proposed	Improvements and	Typical Sections
-------------------	------------------	------------------

Design Year	Average Daily Traffic	Percent Trucks	Design Speed
2019	9,300	6	45 mph
2039	10,900	6	45 mph

Table 2: Design Data

Approximately 7.2 acres of new right of way will be required for this project. There are no prime farmland impacts associated with this project as the limits are within the incorporated portions of the City of Fort Smith and the City of Barling. There are no environmental justice issues or Section 4f/6f properties involved with this project. Field inspections found no evidence of existing underground storage tanks and no hazardous waste deposits were identified.

Two owner occupied businesses will be relocated as a result of this project. Public Law 91-646, Uniform Relocation Assistance Act of 1970, as amended, will apply.

Noise predictions have been made for this project utilizing the Federal Highway Administration's TNM 2.5 (Traffic Noise Model) procedures. Two receptors may be impacted by noise from the project. It was determined that mitigation in the form of a noise barrier would not be feasible due to the need to provide access to these properties. Necessary breaks in the barrier would render it ineffective. A noise analysis is included in Appendix B.

A Phase I cultural resources survey was conducted and the report was submitted to the Department of Arkansas Heritage, State Historic Preservation Officer (SHPO). One previously recorded property was identified in the project area. As a result of damage to the property and modifications to the nearby setting, the property was not considered eligible for the National Register of Historic Places (NRHP). The project will have no adverse impact on cultural resources. The SHPO response and clearance letter are included in Appendix C.

Sebastian County participates in the National Flood Insurance Program. A small portion of both the eastern and western ends of the project right of way are within Zone A, the 100-year floodplain. The final project design will be reviewed to confirm that the design is adequate and that the potential risk to life and property are minimized. Adjacent properties should not be impacted nor have a greater flood risk than existed before construction of the project. None of the encroachments will constitute a substantial floodplain encroachment or a risk to property or life.

During the field investigation, six streams were identified as crossing or adjacent to the project corridor. Approximately 2,633 linear feet of stream impacts are anticipated as a result of the proposed project. No wetland areas were observed within the project area; therefore no wetland impacts are anticipated. Construction of the proposed project should be allowed under the terms of a Section 404 Nationwide 23 Permit as defined in

Job Number 040716 Tier 3 Categorical Exclusion Page 3 of 3

the Federal Register 82(4):1860-2008. It is expected that compensatory mitigation will be required for the stream impacts. A Wetland Finding and Stream Inventory Report have been submitted to the USACE and are included in Appendix D.

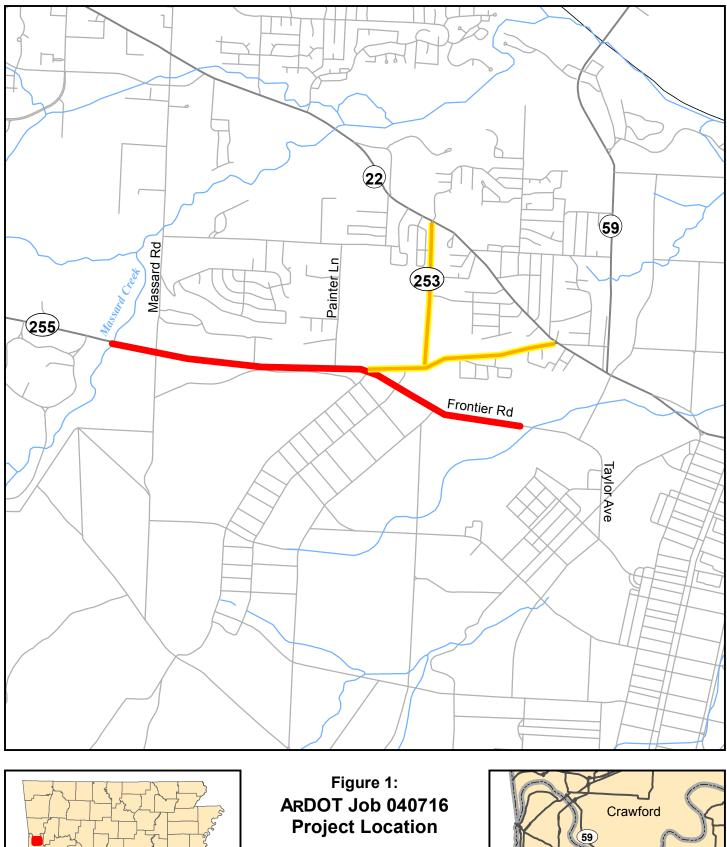
The project lies within the range or proximity of five federally protected threatened or endangered species. Those species include the northern long-eared bat (*Myotis septentrionalis*), Piping Plover (*Charadrius melodus*), Spectaclecase (*Cumberlandia monodonta*), American burying beetle (*Nicrophorus americanus*), and *Geocarpon minimum*. The candidate rattlesnake-master borer moth (*Papaipema eryngii*) is also listed for the project area. Based on the proximity and size of the areas to be cleared and distance to known species, it has been determined that the project may affect, but is not likely to adversely affect, the northern long-eared bat and the American burying beetle. Based on the lack of habitat and distance to known species, it has been determined that the proposed project will have no effect on the Piping Plover, Spectaclecase, and *Geocarpon minimum*. The USFWS concurrence with the determination can be found in Appendix C


A Public Involvement Meeting was held August 28, 2018 in Barling, Arkansas. A synopsis of this meeting is attached in Appendix E.

Listing of Commitments

- Special Provision for Migratory Birds
- Short Term Activity Authorization
- Storm Water Pollution Prevention Plan
- Compensatory Mitigation for Stream Impacts

Figure







Appendix A ARDOT Environmental Impacts Assessment Form

ARDOT ENVIRONMENTAL VERIFICATION CHECKLIST FOR CONSIDERATION OF POTENTIAL IMPACTS

ARDOT Job Number 040716 FAP Number STPF-0065(52) Job Title Massard Creek – Hwy. 22 (Widening & Reloc.) (Hwy. 255) (S) None Minimal Major **Comments-required for each item Environmental Resource** Temporary during construction Air Quality Х **Cultural Resources** Х SHPO clearance attached Economic Х Will not be impacted by project Х **Endangered Species USFWS** concurrence attached Environmental Justice/Title VI No protected populations impacted Х Fish and Wildlife Х Minimal impact to habitat Х Floodplains Small portion of project in Zone A Х **Forest Service Property** None in project area Hazardous Materials/Landfills Х No sites in project area New ROW acquisition of undeveloped and Land Use Х commercial properties Х Migratory Bird SP **Migratory Birds** Navigation/Coast Guard Х No navigable waterways involved Noise Levels Noise Technical Report attached Х Prime Farmland Х None in project area Х **Protected Waters** None occur in project area Х Public Recreation Lands None in project area Public Water Supply/WHPA Х No public water supplies in project area Х Relocatees Two commercial relocations 4f/6f resources not present Section 4(f)/6(f) Х Х No impacts to the social environment Social Underground Storage Tanks Х No USTs in project area Visual No changes to visual environment Х Х Streams Approximately 2,633 linear feet of impacts Х Water Quality Temporary during construction Wetlands Х None in project area Wildlife Refuges Х None in project area Section 401 Water Quality Certification Required? Yes Short-term Activity Authorization Required? Yes Section 404 Permit Required? Yes Type Nationwide Permit 23 Remarks:

Eiic Euselier

_____ Date <u>12/10/2018</u>

Appendix B Noise Analysis



2505 21st Avenue South, Suite 300 Nashville, TN 37212 (615) 997-3982 <u>cpatton@bowlbyassociates.com</u>

November 9, 2018

Mr. Mike Burns, P.E. Senior Vice President Crafton Tull 901 N. 47th Street, Suite 200 Rogers, AR 72756

Subject: Screening Level Noise Analysis Massard Creek – Hwy 22 (Widening and Relocation, Hwy 255) Sebastian County, Arkansas ARDOT Job # 040716

Dear Mr. Burns:

As directed by Arkansas Department of Transportation Environmental Division staff we have conducted a screening level noise analysis on the Highway 255 Widening and Relocation project. This letter serves as our reporting on that analysis.

Fundamentals of Sound and Noise

"Noise" is defined as an unwanted sound. Sounds are described as noise if they interfere with an activity or disturb the person hearing them. Sound is measured in a logarithmic unit called a decibel (dB). The human ear is more sensitive to middle and high frequency sounds than it is to low frequency sounds, so sound levels are weighted to more closely reflect human perceptions. These "A-weighted" sounds are measured using the decibel unit dB(A). Because the dB(A) is based on a logarithmic scale, a 10 dB(A) increase in sound level is generally perceived as twice as loud while a 3 dB(A) increase is just barely perceptible to the human ear.

Sound levels fluctuate with time depending on the sources of the sound audible at a specific location. In addition, the degree of annoyance associated with certain sounds varies by time of day, depending on other ambient sounds affecting the listener and the activities of the listener. The time-varying fluctuations in sound levels at a fixed location can be quite complex, so they are typically reported using statistical or mathematical descriptors that are a function of sound intensity and time. A commonly used descriptor of the equivalent sound level is Leq, which

Mr. Mike Burns November 9, 2018 Page 2

represents the equivalent of a steady, unvarying level over a defined period of time containing the same level of sound energy as the time varying noise environment. Leq(h) is a sound level averaged over one hour. For highway projects, the Leq(h) is commonly used to describe traffic-generated sound levels at locations of outdoor human use and activity (such as residences).

Noise Impact Criteria

Traffic noise impacts take place when the predicted traffic noise levels approach or exceed the noise abatement standard, or when the predicted traffic noise levels exceed the existing noise level by ten dB(A) (decibels on the A-scale). The noise abatement standard of 67 dB(A) is used for sensitive noise receptors such as residences (Activity Category B), and exterior frequent human use areas near schools, churches, parks, and cemeteries (Activity Category C). The noise abatement standard of 72 dB(A) is used for sensitive commercial noise receptors, such as outdoor seating areas of restaurants or office buildings. The term "approach" is considered to be one dB(A) less than the noise abatement standard.

Traffic Noise Analysis

This Type I project of roadway improvements includes widening approximately 1.4 miles of Highway 255 between Log Mile (LM) 1.08 and 2.48 and relocating and widening portions of Highway 255 along the current Frontier Road for approximately 1.1 miles.

This report contains a "Screening Level" traffic noise analysis utilizing the Federal Highway Administration's Traffic Noise Model 2.5 (TNM), proposed roadway information, and projected traffic volumes for 2039.

Traffic noise analyses were performed for the project utilizing TNM to calculate traffic noise levels from the proposed 5-lane cross-section for Highway 255. The 5-lane section consisted of four 11-foot paved travel lanes with one 12-foot center turn lane. An array of receivers was placed at 10-foot intervals away from Highway 255 to determine the approximate distance from the proposed edge of roadway pavement (EOP) to the 66 dB(A) traffic noise level. The model assumed an at-grade condition, no intervening buildings, and a "grass" default ground type. The design speed of 45 mph was used for the traffic noise predictions.

Effects of Project

The traffic noise modeling predicted noise impacts for Category B and C land uses within 70 feet of the proposed project. There are two single family residences within 70 feet of the proposed project: 2308 Church Street and 2310 Church Street.

Mr. Mike Burns November 9, 2018 Page 3

Traffic Noise Abatement

Since noise impacts are expected to result from the project, noise abatement may be needed. Based upon ARDOT's *Policy on Highway Traffic Noise Abatement*, it is generally not feasible to provide noise abatement on non-access controlled roadways. The need to provide access to the roadway from adjacent properties may require further noise abatement analysis.

To avoid noise levels in excess of design levels, any future receptors should be located a minimum of 10 feet beyond the distance that the noise abatement standard is projected to occur. This distance should be used as a general guide and not a specific rule since the noise will vary depending upon the roadway grades and other noise contributions.

Any excessive project noise, due to construction operations, should be of short duration and have a minimum adverse effect on land uses or activities associated with this project area.

If you have any questions or need further information, please contact me.

Sincerely yours,

KGI

Clay Patton Senior Project Manager

Appendix C Agency Coordination and Responses

ARDOT

DEC 7 2018

ENVIRONMENTAL DIVISION

THE DEPARTMENT DE ARKANSAS HERITAGE

> Asa Hutchinson Govemor

Stacy Hurst Director

Arkansas Arts Council

Arkansas Historic Preservation Program

2

Arkansas Natural Heritage Commission

• Arkansas State Archives

.

Delta Cultural Center

Historic Arkansas Museum

Mosaic Templars Cultural Center

• Old State House Museum



ARKANSAS HISTORIC PRESERVATION PROGRAM



1100 North Street Little Rock, AR 72201

(501) 324-9880 fax: (501) 324-9184

info@arkansaspreservation.org www.arkansaspreservation.com December 5, 2018

Mr. John Fleming, Division Head Environmental Division Arkansas State Highway and Transportation Department PO Box 2261 Little Rock, AR 72203-2261

RE: Sebastian County – Fort Smith Section 106 Review – FHWA AHTD Job Number 040716 Massard Creek – Hwy 22 (Widening & Reloc.) (Hwy. 255) (S) Route 255, Section 3 AHPP Tracking Number 102669

Dear Mr. Fleming:

The staff of the Arkansas Historic Preservation Program (AHPP) has reviewed the submitted documents that were submitted regarding the proposed undertaking referenced above.

We agree that SB0633 is not eligible for listing in the National Register of Historic Places; therefore, we concur that the proposed undertaking will have no effect to historic properties and that no further work is required.

Tribes that have expressed an interest in the area include the Caddo Nation (Ms. Tamara Francis), the Cherokee Nation (Ms. Elizabeth Toombs), the Chickasaw Nation (Ms. Karen Brunso), the Choctaw Nation of Oklahoma (Dr. Ian Thompson), the Muscogee (Creek) Nation (Ms. Corain Lowe-Zepeda), the Osage Nation (Dr. Andrea Hunter), the Quapaw Nation of Oklahoma (Mr. Everett Bandy), and the Shawnee Tribe of Oklahoma (Ms. Tonya Tipton). We recommend that they be consulted in accordance with 36 CFR § 800.2 (c) (2).

Thank you for the opportunity to review this undertaking. Please refer to the AHPP Tracking Number listed above in all correspondence. If you have any questions, please call Theresa Russell of my staff at 501-324-9357.

Sincerely,

Scott Kaufman

Director, AHPP

cc: Mr. Randal Looney, Federal Highway Administration Dr. Ann Early, Arkansas Archeological Survey

An Equal Opportunity Employer



ARKANSAS DEPARTMENT OF TRANSPORTATION

ARDOT.gov | IDriveArkansas.com | Scott E. Bennett, P.E., Director

10324 Interstate 30 | P.O. Box 2261 | Little Rock, AR 72203-2261 Phone: 501.569.2000 | Voice/TTY 711 | Fax: 501.569.2400

November 16, 2018

Mr. Melvin Tobin, Field Supervisor U.S. Fish and Wildlife Service Arkansas Ecological Services Field Office 110 South Amity Road, Suite 300 Conway, AR 72032

RE: ARDOT Job Number 040716 Massard Creek - Hwy. 22 (Widening & Reloc.)(Hwy. 255)(S) Sebastian County

Dear Sir:

The Arkansas Department of Transportation, in conjunction with the Federal Highway Administration, is preparing a Categorical Exclusion for the referenced project. The project proposes work to widen and relocate a portion of Hwy. 255 west of Barling, Arkansas. The project begins at the Massard Creek Bridge and follows Hwy. 255 eastward. Approximately 800 feet east of Painter Lane, the project will leave existing Hwy. 255 and connect to Frontier Road. The project will than follow Frontier Road east to the existing 5-lane section just west of Taylor Avenue as shown in Figure 1: Project Location Map. Proposed project improvements in the 2.3 mile corridor include widening from an existing two-lane highway to a four-lane highway with a painted median. The project also includes an overlay of Hwy. 255 from Frontier Road north to Hwy. 22 and an overlay of existing Hwy. 255 from Hwy. 22 west to the relocated portion on new alignment.

Fieldwork was conducted along the corridor on October 15th and 16th, 2018 for the wetland findings and stream inventory. There are three forested/semiforested areas in the corridor where the proposed right-of-way will require the clearing of approximately 2.6 total acres; these areas were also investigated as potential habitat for threatened and endangered species. The stream habitat in the project area does not appear to support, or be suitable habitat, for the spectaclecase (*Cumberlandia monodonta*) or the piping plover (*Charadrius melodus*). There is no suitable habitat in the project area for *Geocarpon minimum*. The wooded areas that will be impacted vary from forests dominated by pines, with some hardwoods in the mid-story, and a dense understory, to semiforested areas with scattered hardwoods and an herbaceous understory. The project will impact approximately 2.6 acres of American burying beetle (*Nicrophorus americanus*) suitable habitat. This habitat includes open areas that appear to be maintained (mowed/brush hogged) on a regular basis. According to American burying beetle survey protocol from the USFWS, the project will not meet one of the eleven characteristics required to initiate action. There are a few larger oaks in open yards along the corridor of which approximately 0.32 acres will be cleared. However, as the 4(d) checklist notes, no northern long-eared bat (*Myotis septentrionalis*) hibernaculum or maternity roost trees are near the project. Construction will lengthen two existing box culverts.

Based on the proximity and size of the area to be cleared and distance to known species, it is our determination that the project may, but is not likely to adversely affect the northern long-eared bat and American burying beetle. Based on the lack of habitat and distance to known species, it is our determination that the project will have no effect on the piping plover, spectaclecase, and *Geocarpon minimum*. ARDOT is requesting concurrence of the effects determination included in this letter, as concerns the listed threatened and endangered species for the project area.

Please find attached a completed Northern Long-Eared Bat 4(d) Rule Streamlined Consultation Form as well as a completed Consistency Letter (IPaC Consultation Code: 04ER1000-2019-SLI-0080) and a species list. A Categorical Exclusion is being prepared that will include any recommendations deemed necessary for the project, per USFWS coordination.

If additional information regarding the referenced projects is needed, please contact Jonathan Martinez at (504) 799-1376.

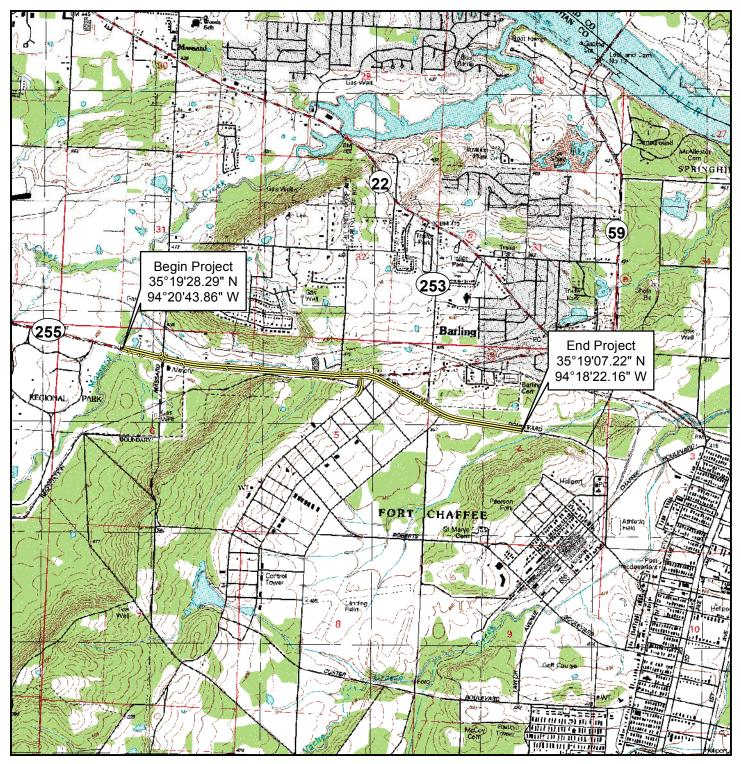
Sincerely,

John Fleming Division Head Environmental Division

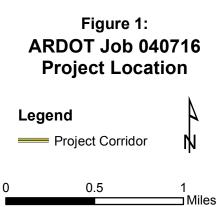
Enclosures

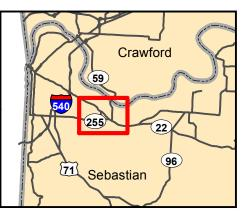
c: Figure 1: Project Location
 IPaC generated T&E Species List
 NLEB 4(d) Rule Streamlined Consultation Form

JF:_:_











United States Department of the Interior

FISH AND WILDLIFE SERVICE Arkansas Ecological Services Field Office 110 South Amity Suite 300 Conway, AR 72032-8975 Phone: (501) 513-4470 Fax: (501) 513-4480 http://www.fws.gov/arkansas-es



In Reply Refer To: Consultation Code: 04ER1000-2019-SLI-0080 Event Code: 04ER1000-2019-E-00161 Project Name: ARDOT Job 040716 October 26, 2018

Subject: List of threatened and endangered species that may occur in your proposed project location, and/or may be affected by your proposed project

To Whom It May Concern:

The enclosed species list identifies endangered, threatened, proposed, and candidate species, as well as proposed and final designated critical habitat, that may occur within the boundary of your proposed project and/or may be affected by your proposed project. The species list fulfills the requirements of the U.S. Fish and Wildlife Service (Service) under section 7(c) of the Endangered Species Act (Act) of 1973, as amended (16 U.S.C. 1531 *et seq.*). This letter only provides an official species list and technical assistance; if you determine that listed species and/or designated critical habitat may be affected in any way by the proposed project, even if the effect is wholly beneficial, consultation with the Service will be necessary.

The purpose of the Act is to provide a means whereby threatened and endangered species and the ecosystems upon which they depend may be conserved. Under sections 7(a)(1) and 7(a)(2) of the Act and its implementing regulations (50 CFR 402 *et seq.*), federal agencies are required to utilize their authorities to carry out programs for the conservation of threatened and endangered species and to determine whether projects may affect threatened and endangered species and/or designated critical habitat. More information on the regulations and procedures for section 7 consultation, including the role of permit or license applicants, can be found on our website.

Please visit our website at http://www.fws.gov/arkansas-es/IPaC/home.html for speciesspecific guidance to avoid and minimize adverse effects to federally endangered, threatened, proposed, and candidate species. Our web site also contains additional information on species life history and habitat requirements that may be useful in project planning. If your project involves in-stream construction activities, oil and natural gas infrastructure, road construction, transmission lines, or communication towers, please review our project specific guidance at <u>http://www.fws.gov/arkansas-es/IPaC/ProjSpec.html</u>.

The karst region of Arkansas is a unique region that covers the **northern third of Arkansas** and we have specific guidance to conserve sensitive cave-obligate and bat species. **Please visit** <u>http://www.fws.gov/arkansas-es/IPaC/Karst.html</u> to determine if your project occurs in the karst region and to view karst specific-guidance. Proper implementation and maintenance of best management practices specified in these guidance documents is necessary to avoid adverse effects to federally protected species and often avoids the more lengthy formal consultation process.

If your species list includes any mussels, Northern Long-eared Bat, Indiana Bat, Yellowcheek Darter, Red-cockaded Woodpecker, or American Burying Beetle, your project may require a presence/absence and/or habitat survey prior to commencing project activities. Please check the appropriate species-specific guidance on our website to determine if your project requires a survey. We strongly recommend that you contact the appropriate staff species lead biologist (see office directory or species page) prior to conducting presence/absence surveys to ensure the appropriate level of effort and methodology.

Under the ESA, it is the responsibility of the Federal action agency or its designated representative to determine if a proposed action "may affect" endangered, threatened, or proposed species, or designated critical habitat, and if so, to consult with the Service further. Similarly, it is the responsibility of the Federal action agency or project proponent, not the Service, to make "no effect" determinations. If you determine that your proposed action will have "no effect" on threatened or endangered species or their respective critical habitat, you do not need to seek concurrence with the Service. Nevertheless, it is a violation of Federal law to harm or harass any federally-listed threatened or endangered fish or wildlife species without the appropriate permit.

Through the consultation process, we will analyze information contained in a biological assessment that you provide. If your proposed action is associated with Federal funding or permitting, consultation will occur with the Federal agency under section 7(a)(2) of the ESA. Otherwise, an incidental take permit pursuant to section 10(a)(1)(B) of the ESA (also known as a habitat conservation plan) is necessary to harm or harass federally listed threatened or endangered fish or wildlife species. In either case, there is no mechanism for authorizing incidental take "after-the-fact." For more information regarding formal consultation and HCPs, please see the Service's Consultation Handbook and Habitat Conservation Plans at www.fws.gov/ endangered/esa-library/index.html#consultations.

New information based on updated surveys, changes in the abundance and distribution of species, changed habitat conditions, or other factors could change this list. Please feel free to contact us if you need more current information or assistance regarding the potential impacts to federally proposed, listed, and candidate species and federally designated and proposed critical habitat. Please note that under 50 CFR 402.12(e) of the regulations implementing section 7 of the Act, **the accuracy of this species list should be verified after 90 days.** This verification can be

completed formally or informally as desired. The Service recommends that verification be completed by visiting the ECOS-IPaC website at regular intervals during project planning and implementation for updates to species lists and information. An updated list may be requested through the ECOS-IPaC system by completing the same process used to receive the enclosed list.

We appreciate your concern for threatened and endangered species. The Service encourages Federal agencies to include conservation of threatened and endangered species into their project planning to further the purposes of the Act. **Please include the Consultation Tracking Number in the header of this letter with any request for consultation or correspondence about your project that you submit to our office.**

Attachment(s):

Official Species List

Official Species List

This list is provided pursuant to Section 7 of the Endangered Species Act, and fulfills the requirement for Federal agencies to "request of the Secretary of the Interior information whether any species which is listed or proposed to be listed may be present in the area of a proposed action".

This species list is provided by:

Arkansas Ecological Services Field Office

110 South Amity Suite 300 Conway, AR 72032-8975 (501) 513-4470

Project Summary

04ER1000-2019-SLI-0080
04ER1000-2019-E-00161
ARDOT Job 040716
TRANSPORTATION

Project Description: Massard Creek - Hwy. 22 (Widening & Reloc.) (Hwy. 255) (S)

Project Location:

Approximate location of the project can be viewed in Google Maps: <u>https://www.google.com/maps/place/35.32146315189436N94.31694786152201W</u>



Counties: Sebastian, AR

Endangered Species Act Species

There is a total of 7 threatened, endangered, or candidate species on this species list.

Species on this list should be considered in an effects analysis for your project and could include species that exist in another geographic area. For example, certain fish may appear on the species list because a project could affect downstream species.

IPaC does not display listed species or critical habitats under the sole jurisdiction of NOAA Fisheries¹, as USFWS does not have the authority to speak on behalf of NOAA and the Department of Commerce.

See the "Critical habitats" section below for those critical habitats that lie wholly or partially within your project area under this office's jurisdiction. Please contact the designated FWS office if you have questions.

1. <u>NOAA Fisheries</u>, also known as the National Marine Fisheries Service (NMFS), is an office of the National Oceanic and Atmospheric Administration within the Department of Commerce.

Mammals

NAME	STATUS
Northern Long-eared Bat <i>Myotis septentrionalis</i> No critical habitat has been designated for this species. Species profile: <u>https://ecos.fws.gov/ecp/species/9045</u>	Threatened
Birds	
NAME	STATUS
 Piping Plover Charadrius melodus Population: [Atlantic Coast and Northern Great Plains populations] - Wherever found, except those areas where listed as endangered. There is final critical habitat for this species. Your location is outside the critical habitat. Species profile: <u>https://ecos.fws.gov/ecp/species/6039</u> 	Threatened

Clams

NAME	STATUS
Spectaclecase (mussel) Cumberlandia monodonta	Endangered
No critical habitat has been designated for this species.	-

Species profile: https://ecos.fws.gov/ecp/species/7867

Insects

NAME	STATUS
American Burying Beetle <i>Nicrophorus americanus</i> Population: Ex Pop, SW Missouri No critical habitat has been designated for this species. Species profile: <u>https://ecos.fws.gov/ecp/species/66</u>	Experimental Population, Non- Essential
American Burying Beetle <i>Nicrophorus americanus</i> Population: Wherever found, except where listed as an experimental population No critical habitat has been designated for this species. Species profile: <u>https://ecos.fws.gov/ecp/species/66</u>	Endangered
Rattlesnake-master Borer Moth <i>Papaipema eryngii</i> No critical habitat has been designated for this species. Species profile: <u>https://ecos.fws.gov/ecp/species/7863</u> Flowering Plants	Candidate
-	

NAME	STATUS
Geocarpon minimum	Threatened
No critical habitat has been designated for this species.	
Species profile: https://ecos.fws.gov/ecp/species/7699	

Critical habitats

THERE ARE NO CRITICAL HABITATS WITHIN YOUR PROJECT AREA UNDER THIS OFFICE'S JURISDICTION.

Northern Long-Eared Bat 4(d) Rule Streamlined Consultation Form

Federal agencies should use this form for the optional streamlined consultation framework for the northern longeared bat (NLEB). This framework allows federal agencies to rely upon the U.S. Fish and Wildlife Service's (USFWS) January 5, 2016, intra-Service Programmatic Biological Opinion (BO) on the final 4(d) rule for the NLEB for section 7(a)(2) compliance by: (1) notifying the USFWS that an action agency will use the streamlined framework; (2) describing the project with sufficient detail to support the required determination; and (3) enabling the USFWS to track effects and determine if reinitiation of consultation is required per 50 CFR 402.16.

This form is not necessary if an agency determines that a proposed action will have no effect to the NLEB or if the USFWS has concurred in writing with an agency's determination that a proposed action may affect, but is not likely to adversely affect the NLEB (i.e., the standard informal consultation process). Actions that may cause prohibited incidental take require separate formal consultation. Providing this information does not address section 7(a)(2) compliance for any other listed species.

Information to Determine 4(d) Rule Compliance:	YES	NO
1. Does the project occur wholly outside of the WNS Zone ¹ ?		\boxtimes
2. Have you contacted the appropriate agency ² to determine if your project is near known hibernacula or maternity roost trees?		
3. Could the project disturb hibernating NLEBs in a known hibernaculum?		\boxtimes
4. Could the project alter the entrance or interior environment of a known hibernaculum?		\boxtimes
5. Does the project remove any trees within 0.25 miles of a known hibernaculum at any time of year?		\boxtimes
6. Would the project cut or destroy known occupied maternity roost trees, or any other trees within a 150-foot radius from the maternity roost tree from June 1 through July 31.		

You are eligible to use this form if you have answered yes to question #1 <u>or</u> yes to question #2 <u>and</u> no to questions 3, 4, 5 and 6. The remainder of the form will be used by the USFWS to track our assumptions in the BO.

Agency and Applicant³ AECOM on behalf of Arkansas Department of Transportation

jonathan.w.martinez@aecom.com, 504-799-1376

Project Name: Massard Creek – Hwy. 22 (Widening & Reloc.)(Hwy. 255)(S)

Project Location (include coordinates if known): Sebastian County (35.32297,-94.320503)

Basic Project Description (provide narrative below or attach additional information): Widen and relocate a portion of Hwy. 255 west of Barling, Arkansas (Job No. 040716).

¹ http://www.fws.gov/midwest/endangered/mammals/nleb/pdf/WNSZone.pdf

² See http://www.fws.gov/midwest/endangered/mammals/nleb/nhisites.html

³ If applicable - only needed for federal actions with applicants (e.g., for a permit, etc.) who are party to the consultation.

General Project Information	YES	NO
Does the project occur within 0.25 miles of a known hibernaculum?		\mathbb{X}
Does the project occur within 150 feet of a known maternity roost tree?		\boxtimes
Does the project include forest conversion ⁴ ? (if yes, report acreage below)		\boxtimes
Estimated total acres of forest conversion		
If known, estimated acres ⁵ of forest conversion from April 1 to October 31		
If known, estimated acres of forest conversion from June 1 to July 31 ⁶		
Does the project include timber harvest? (if yes, report acreage below)	\boxtimes	
Estimated total acres of timber harvest	2.6 a	cres
If known, estimated acres of timber harvest from April 1 to October 31	0)
If known, estimated acres of timber harvest from June 1 to July 31	0)
Does the project include prescribed fire? (if yes, report acreage below)		\boxtimes
Estimated total acres of prescribed fire		
If known, estimated acres of prescribed fire from April 1 to October 31		
If known, estimated acres of prescribed fire from June 1 to July 31		
Does the project install new wind turbines? (if yes, report capacity in MW below)		\boxtimes
Estimated wind capacity (MW)		

Agency Determination:

By signing this form, the action agency determines that this project may affect the NLEB, but that any resulting incidental take of the NLEB is not prohibited by the final 4(d) rule.

If the USFWS does not respond within 30 days from submittal of this form, the action agency may presume that its determination is informed by the best available information and that its project responsibilities under 7(a)(2) with respect to the NLEB are fulfilled through the USFWS January 5, 2016, Programmatic BO. The action agency will update this determination annually for multi-year activities.

The action agency understands that the USFWS presumes that all activities are implemented as described herein. The action agency will promptly report any departures from the described activities to the appropriate USFWS Field Office. The action agency will provide the appropriate USFWS Field Office with the results of any surveys conducted for the NLEB. Involved parties will promptly notify the appropriate USFWS Field Office upon finding a dead, injured, or sick NLEB.

Signature: _____

Date Submitted: _____

⁴ Any activity that temporarily or permanently removes suitable forested habitat, including, but not limited to, tree removal from development, energy production and transmission, mining, agriculture, etc. (see page 48 of the BO).

⁵ If the project removes less than 10 trees and the acreage is unknown, report the acreage as less than 0.1 acre.

⁶ If the activity includes tree clearing in June and July, also include those acreage in April to October.



IN REPLY REFER TO

United States Department of the Interior

FISH AND WILDLIFE SERVICE

Arkansas Ecological Service Field Office 110 South Amity Road, Suite 300 Conway, Arkansas 72032

December 4, 2018



Mr. John Fleming c/o Josh Seagraves Arkansas Department of Transportation 10324 Interstate 30 Little Rock, AR 72209

Dear Mr. Fleming,

The Service has reviewed your assessment and determinations for Arkansas Department of Transportation (ArDOT) Job Number 040716, Massard Creek - Hwy. 22 (Widening & Relocation)(Hwy. 255)(S), Sebastian County, Arkansas. The project was described and assessed as follows (abbreviated):

The official species list identified the spectaclecase (*Cumberlandia monodonta*), piping plover (*Charadrius melodus*), Geocarpon minimum, American burying beetle (*Nicrophorus americanus*), and northern long-eared bat (*Myotis septentrionalis*) as threatened or endangered species potentially occurring within the project area. Habitat assessments were conducted along the corridor on October 15-16, 2018. There are three forested/semi-forested areas in the corridor where the proposed right-of-way will require the clearing of approximately 2.6 total acres. The remainder of the habitat is either urban or previously cleared rights-of-way. The habitat in the project area does not appear to be suitable for the spectaclecase, piping plover, or Geocarpon.

The wooded areas that will be impacted vary from forests dominated by pines, with some hardwoods in the mid-story and a dense understory, to semi-forested areas with scattered hardwoods and an herbaceous understory. The project will impact approximately 2.6 acres of potentially suitable American burying beetle (*Nicrophorus americanus*) habitat. This habitat includes open areas that appear to be maintained (mowed/brush hogged) on a regular basis. According to American burying beetle survey protocol from the USFWS, the project falls below the acreage threshold established in the Arkansas Field Office's American Burying Beetle Survey Guidance.

Based on the proximity and size of the area to be cleared and distance to known species, it is our determination that the project may, but is not likely to adversely affect the northern long-eared bat and American burying beetle. Based on the lack of habitat and distance to known species, it is our determination that the project will have no effect on the piping plover, spectaclecase, and Geocarpon minimum. ARDOT requests concurrence for the effects determinations included in this letter.

Mr. John Fleming

(The official species list, Northern Long-Eared Bat 4(d) Rule Streamlined Consultation Form and Consistency Letter (IPaC Consultation Code:04ER1000-2019-SL1-0080) and a species list were attached.)

The Service has reviewed your determination that the proposed action will not result in any prohibited incidental take for Northern Long-eared Bat. This project may affect the Northern Long-eared Bat; however, there are no effects beyond those previously disclosed in the Service's programmatic biological opinion for the final 4(d) rule dated January 5, 2016. Any taking that may occur incidental to this project is not prohibited under the final 4(d) rule (50 CFR§17.40(o)).

This project is consistent with the description of the proposed action in the programmatic biological opinion, and the 4(d) rule does not prohibit incidental take of the Northern Long-eared Bat that may occur as a result of this project. Therefore, the programmatic biological opinion satisfies the "action agency" responsibilities under ESA section 7(a)(2) relative to the Northern Long-eared Bat for this project.

Please keep in mind that you must report any departures from the plans submitted; results of any surveys conducted; or any dead, injured, or sick Northern Long-eared Bats that are found to this office. If this project is not completed within one year of this letter, you must update your determination and resubmit the required information.

The Service has reviewed the information you provided along with our records for the affected area of this action. Due to the limited size of the construction area, the proximity to the existing right-of-way (habitat that is currently either urban or previously cleared rights-of-way), minimal adjacent habitat being disturbed, minimal ground disturbance (falls below the acreage threshold for American Burying Beetle Survey Guidance), proximity to existing adjacent noise and other anthropogenic disturbance factors, and distance to known species locations; the Service concurs with your determination of "may affect, but is not likely to adversely affect for American Burying Beetle. Furthermore, the Service has no information to suggest that any other listed species would be affected by this action; therefore, the Service agrees with your assessment for all other species identified. No further action is required at this time.

For further assistance or if you have any questions, please contact Lindsey Lewis at (501) 513-4489 or lindsey_lewis@fws.gov.

Sincerely,

Melvin L. Tobin Field Supervisor

cc: Read File

Filename: C:\Users\lilewis\Documents\PROJECTS\FY2019\ARDOT\Job Number 040716\AFO Letter - ArDOT Job 040716 - Comments.docx Appendix D Wetland Findings and Stream Inventory Report

Wetland Findings and Stream Inventory Report Massard Creek – Hwy. 22 (Widening & Reloc.)(Hwy. 255) (S) ARDOT Job No. 040716

October 26, 2018

Table of Contents

1.0	Introduction1
2.0	General Site Description and Setting1
3.0	Water Resources1
	Stream 12
	Stream 26
	Stream 36
	Stream 4
	Stream 5
	Stream 610
	Wetlands12
Apper	ndix A – Figures (Project Location; Aerial Maps; USGS Topographic Maps; Soils Maps)
Apper	ndix B – Data Forms and Photo Logs

1.0 Introduction

The Arkansas Department of Transportation (ARDOT) is proposing work to widen and relocate a portion of Hwy. 255 west of Barling, Arkansas. The project begins at the Massard Creek Bridge and follows Hwy. 255 eastward. Approximately 800 feet east of Painter Lane, the project will leave existing Hwy. 255 and connect to Frontier Road. The project will than follow Frontier Road east to the existing 5-lane section just west of Taylor Avenue as shown in Figure 1: Project Location Map. Proposed project improvements in the 2.3 mile corridor include widening from an existing two-lane highway to a four-lane highway with a painted median. The project also includes an overlay of Hwy. 253 from Frontier Road north to Hwy. 22 and an overlay of existing Hwy. 255 from Hwy. 22 west to the relocated portion on new alignment.

In compliance with ARDOT guidance, the Federal Clean Water Act, and the National Environmental Policy Act, water resources were identified in the Hwy. 255 widening/relocation project improvement area. This report presents observed water resource information for agency use in their jurisdictional "waters of the United States" determination. Water resources in the project area were evaluated on October 15th and 16th, 2018, in accordance with the U.S. Army Corps of Engineers guidance, including Regional Supplement to the Corps of Engineers Wetland Delineation Manual: Eastern Mountains and Piedmont Region and Regulatory Guidance Letter (RGL) 05-05 for Ordinary High Water Mark (OHWM) Identification. Soils throughout the project area, in particular those in low lying areas and floodplains, were frequently checked for hydric soil indicators to confirm wetland presence or absence.

2.0 General Site Description and Setting

The site is located west of the City of Barling and is split between the Massard Creek Watershed (HUC 01040611) and the Upper Little Vache Grasse Creek Watershed (HUC 02010502). The Level IV Ecoregion classification for the project corridor is the Arkansas Valley Plains (Region 37d), which is underlain by hard sandstone capped hilltops and ridges and hillsides and valleys underlain by shale. Based on the U.S. Geological Survey (USGS) topographic maps, the project corridor elevations generally range from 420 to 510 feet. Upland vegetation dominates the project corridor and includes native oak-hickory-pine forest.

The project area includes maintained plant communities that are located along the existing road shoulder and in front of commercial buildings and residential homes. Areas along the western portion of the project corridor, particularly around the intersection of Massard Road, have been substantially developed with commercial and residential land use. The eastern portion of the project corridor is more sparsely developed with large open areas and several undeveloped tracts covered by natural plant communities, especially south of Frontier Road.

3.0 Water Resources

Jurisdictional Waters of the U.S. are defined by 33 CFR Part 328.8(b) and are protected by Section 404 of the Clean Water Act (33 USC 1344). During the field and report analysis period, six streams were identified as crossing or adjacent to the project corridor (see attached Water Resources Maps). Four of the streams appear to be low-quality, ephemeral streams (identified on the maps as Stream 3, Stream 4, Stream 5, and Stream 6), one appears to be low-quality, perennial streams (identified as Stream 1) and one and appears to be low-quality, intermittent

streams (identified as Stream 2). The six streams should be considered jurisdictional waters of the United States. Ephemeral roadside ditches were observed throughout the corridor and are not individually documented in this report. In the associated stream descriptions below, the four ephemeral streams are described with low water flow. The project area had received 1 to 2 inches of rainfall in the previous 24-hour period. At the time of observation, there was still residual flow (runoff) in these streams to varying degrees. Throughout the project corridor, observed soils were well drained loam/clay loam soils with varying percentages of gravel content. Table 1 below summarizes the location of the identified resources and is followed by a brief description and photographs. It should be noted that the assumed potential impacts listed in Table 1 are direct impacts associated with replacing or extending a culvert, or stream relocation as part of the roadway widening.

ID Number	Stream Name / Status	Station Number Crossing	Approx. GIS Coordinates (Lat/Long)		OHWM Elevation (feet msl) ¹	On-site Quantity ²	Assumed Potential Impacts
Stream 1	Unnamed / Perennial	$123 + 50^3$	35° 19' 24.18" N	94° 20' 14.89" W	426	1,639 feet	1,379 feet
Stream 1	Unnamed / Perennial	$154+00^{3}$	35° 19' 22.96" N	94° 19' 38.79" W	452	1,273 feet	987 feet
Stream 2	Unnamed / Intermittent	151+45 ⁴	35° 19' 23.48" N	94° 19' 41.48" W	448	246 feet	17 feet
Stream 3	Unnamed / Ephemeral	158+16	35° 19' 21.93" N	94° 19' 33.80" W	458	97 feet	59 feet
Stream 4	Unnamed / Ephemeral	180+40	35° 19' 19.57" N	94° 19' 07.64" W	491	146 feet	24 feet
Stream 5	Unnamed / Ephemeral	211+51	35° 19' 08.50" N	94° 18' 33.02" W	432	367 feet	78 feet
Stream 6	Unnamed / Ephemeral	218+33	35° 19' 07.52" N	94° 18' 24.88" W	428	291 feet	63 feet

Table 1 Summary of Streams Identified

Notes: ¹OHWM elevations taken from existing survey contours and not field measured. ²On-site quantity is the length within the NEPA boundary.

³Stream 1 parallels the project corridor within the required ROW for a distance at two locations, the station number crossing and GPS coordinates are the approximate center point for that portion. ⁴Stream 2 enters Stream 1 at the noted location.

Stream 1

Stream 1 is an unnamed tributary of Massard Creek that flows west along the north side of existing Hwy. 255 and enters the required right-of-way between Massard Road and Red Oak Court and again between South 92nd Street and Painter Lane. Near Red Oak Court, Stream 1 is approximately 3 to 15 feet wide and is incised 1 to 8 feet with a rock, gravel, and clay channel substrate. The water width matched the channel width variably 3 to 15 feet with a low to moderate flow averaging 4 to 8 inches deep. The channel had several large pools with depths of 1 to 2 feet where several fish species were observed. The channel appeared to exhibit variable bed and bank continuity, stream substrate, and the presence of streambed vegetation. The majority of the stream at this location is a modified, fairly straight channel with maintained grass slopes and flows adjacent to the highway. When the channel enters the right-of-way on the east end, the channel makes an s-curve and exhibits cut banks that vary from 4 to 8 feet. Based upon observed conditions, Stream 1 has an OHWM and perennial flow.



Stream 1, facing downstream north of existing Hwy. 255 at eastern end where Stream 1 enters the right-of-way.



Stream 1, facing downstream north of existing Hwy. 255 at western end where Stream 1 turns northwest and exits the right-of-way.

Near Painter Lane, Stream 1 is adjacent to a large Walmart Distribution Facility and has been modified in selected sections. Stream 1 is approximately 3 feet wide and 3 to 8 inches deep with sediment and gravel channel substrate intermixed with rock. The channel is incised 6 to 8 feet and the banks are modified slopes that appear to be sprayed to control vegetation. The water width matched the channel width variably at 3 feet with a low to moderate flow. The channel transitions to a concrete lined channel for approximately 250 feet. The channel then transitions back to a natural channel, 2 to 8 feet in width and is incised from 2 to 8 feet with a rock, gravel, and clay channel substrate. The channel appeared to exhibit variable bed and bank continuity, stream substrate, and the presence of streambed vegetation. Based upon observed conditions, the section of Stream 1 near Painter Lane also has an OHWM and perennial flow.



Stream 1, facing upstream north of existing Hwy. 255 at eastern end where Stream 1 enters the right-of-way.



Stream 1, facing downstream north of existing Hwy. 255 where Stream 1 is concrete lined.



Stream 1, facing downstream north of existing Hwy. 255 at western end where Stream 2 enters and Stream 1 turns northwest and exits the right-of-way.

Stream 2

Stream 2 is an unnamed tributary of Massard Creek that flows south and enters the proposed project right-of-way connecting into Stream 1 west of Painter Road and the Walmart Distribution Center. Stream 2 is approximately 3 feet wide and 1 to 6 inches deep with sediment and gravel channel substrate intermixed with rock. The channel is incised 1 to 2 feet and the banks are heavily vegetated. The water width matched the channel width variably at 3 feet with a low flow. The channel appeared to exhibit variable bed and bank continuity, stream substrate, and the absence of streambed vegetation. Based on observed conditions, Stream 2 does have an OHWM and intermittent flow.



Stream 2, facing upstream as it enters Stream 1, north of Hwy. 255

Stream 3

Stream 3 is an unnamed tributary of Massard Creek that flows north through the project corridor. Stream 3 has been channelized and confined to a concrete box culvert that runs under Hwy. 255 and a gas pipeline right-of-way on the south side of Hwy. 255. There is approximately 15 feet of open channel between the concrete apron and the headwall of the box culvert. On the north side of Hwy. 255, there is approximately 10 feet of eroded channel between the concrete apron of the box culvert and the concrete lined portion that connects to Stream 1. The section of the channel between the Hwy. 255 box culvert and the culverts under the gas pipeline right-of-way is an approximate 15 foot wide pool that varies in depth from 1 to 2 feet. The water width matched the channel width; the stream had no flow and was highly degraded. The modified portion of the channel between the Hwy. 255 box culvert and the concrete lined portion is approximately 10 feet wide and 3 to 8 inches deep with a gravel and sediment substrate. The water width matched

the channel width (8 to 10 feet) and exhibited no flow. The channel has been heavily eroded and degraded. Based on observed conditions, Stream 3 does have an OHWM and ephemeral flow.



Stream 3, facing downstream south of existing Hwy. 255



Stream 3, facing upstream north of existing Hwy. 255

Stream 4

Stream 4 is an unnamed tributary of Little Vache Grasse Creek that flows southeast. This stream originates in an open, maintained grass area north of Frontier Road and crosses under Frontier Road into a forested area leaving the project area. The stream north of Frontier Road, the stream is a swale with the entire channel maintained grass. South of Frontier Road, the stream is a swale through the existing right-of-way to the tree line. Inside the forested area, Stream 4 widens to approximately 4 feet and is incised 6 to 12 inches with a gravel and clay substrate. The water width varied from 1 to 3 feet with a low flow averaging 1 to 4 inches deep. Portions of the channel within the existing right-of-way have been heavily modified and re-aligned with no apparent streambed characteristics present. Inside the forested area, Stream 4 has a clearly defined channel with no stream bed vegetation present. Based upon observed conditions, Stream 4 has an OHWM and ephemeral flow.



Stream 4, facing downstream south of Frontier Road

Stream 5

Stream 5 is an unnamed tributary of Little Vache Grasse Creek that flows southeast and crosses under Frontier Road just west of the APAC Inc. building. Stream 5 appears to have been partially channelized on both the north and south sides of Frontier Road, and is located in an open, maintained grass area that includes the roadway right-of-way. North of Frontier Road, Stream 5 is approximately 3 to 5 feet wide and is incised 1 to 3 feet with a sand and clay channel substrate. The water width matched the channel width variably 1 to 2 feet with a low flow averaging 2 to 4 inches deep. The channel becomes more eroded and incised north of the existing right-of-way and eventually broadens into a swale. South of Frontier Road, Stream 5 is approximately 3 to 6 feet wide and is incised 2 to 4 feet with a sand and clay channel substrate.

The water width matched the channel width variably 2 to 4 feet with a low flow averaging 2 to 4 inches deep. There are some larger pools where the banks are highly eroded. The stream channel is highly vegetated; however, the plants are not aquatic vegetation but native plants typical of a ruderal environment. Based upon observed conditions, Stream 5 has an OHWM and ephemeral flow.



Stream 5, facing upstream north of existing Frontier Road



Stream 5, facing downstream south of existing Frontier Road

Stream 6

Stream 6 is an unnamed tributary of Little Vache Grasse Creek that flows southeast and crosses under Frontier Road just west of the ARDOT District 4 building. Stream 6 appears to have been partially channelized on both the north and south sides of Frontier Road, and is located in an open, maintained grass area that includes the roadway right-of-way. North of Frontier Road, Stream 6 is approximately 1 to 3 feet wide and is incised 1 to 3 feet with a sand and clay channel substrate. The water width matched the channel width variably 1 to 2 feet with a low flow averaging 2 to 4 inches deep. The channel is eroded and incised with deeper wash holes. South of Frontier Road, Stream 6 is approximately 2 to 4 feet wide and is incised 1 to 3 feet with a sand and clay channel substrate. The water width matched the channel width variably 1 to 3 feet with a sand and clay channel substrate. The water width matched the channel is incised 1 to 3 feet with a second and clay channel substrate. The water width matched the channel width variably 1 to 3 feet with a sand and clay channel substrate. The water width matched the channel is more shallow and much less eroded than on the north side. The stream channel is highly vegetated; however, the plants are not aquatic vegetation but native plants typical of a ruderal environment. Based upon observed conditions, Stream 6 has an OHWM and ephemeral flow.



Stream 6, facing upstream north of existing Frontier Road



Stream 6, facing downstream south of existing Frontier Road

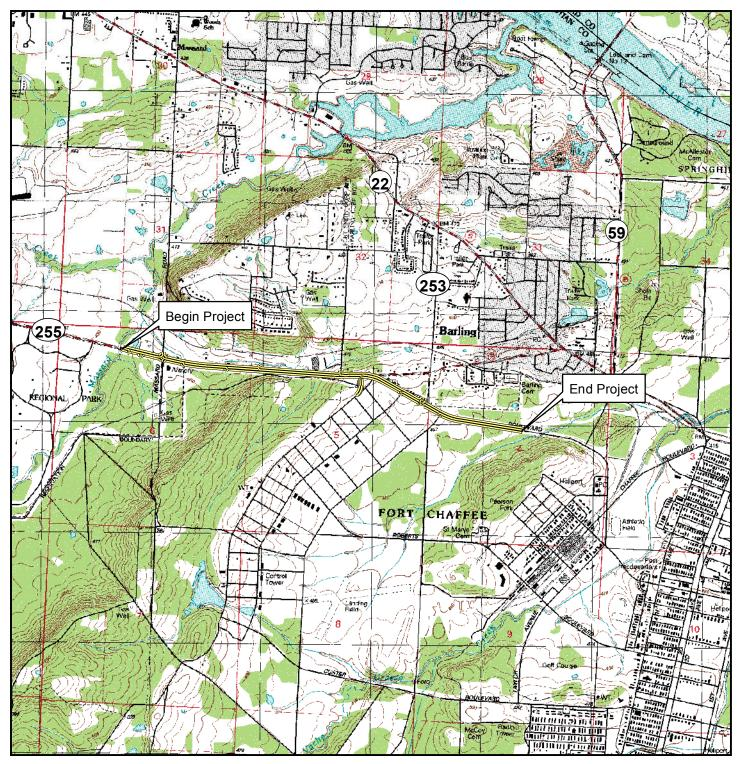
Wetlands

Nine data points were taken along the project corridor to present observed field conditions. Eight of the data points were adjacent to a stream channel to verify the potential of wetlands present adjacent to and associated with the streams. Data forms and associated site photos for the nine upland data points are included in Appendix B. No wetland areas were identified during the field investigation.

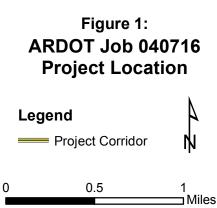
Wetland Findings and Stream Inventory Report

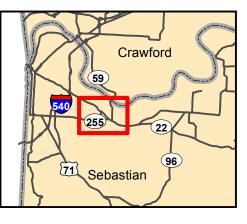
Appendix A

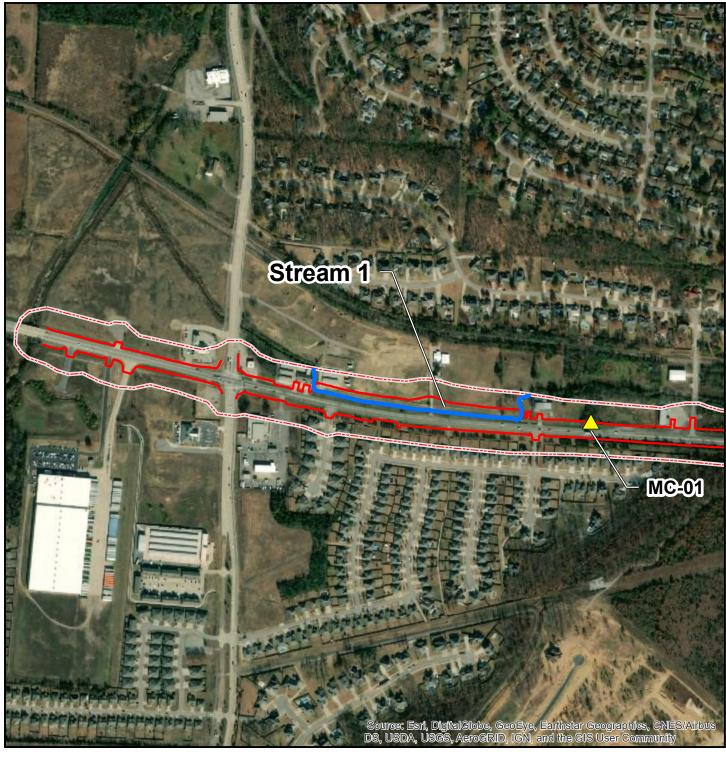
Figures



















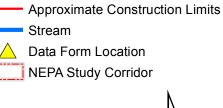






600

1,200







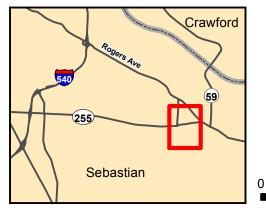
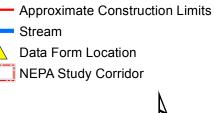


Figure 2c: Le ARDOT Job 040716 – Water Resources –

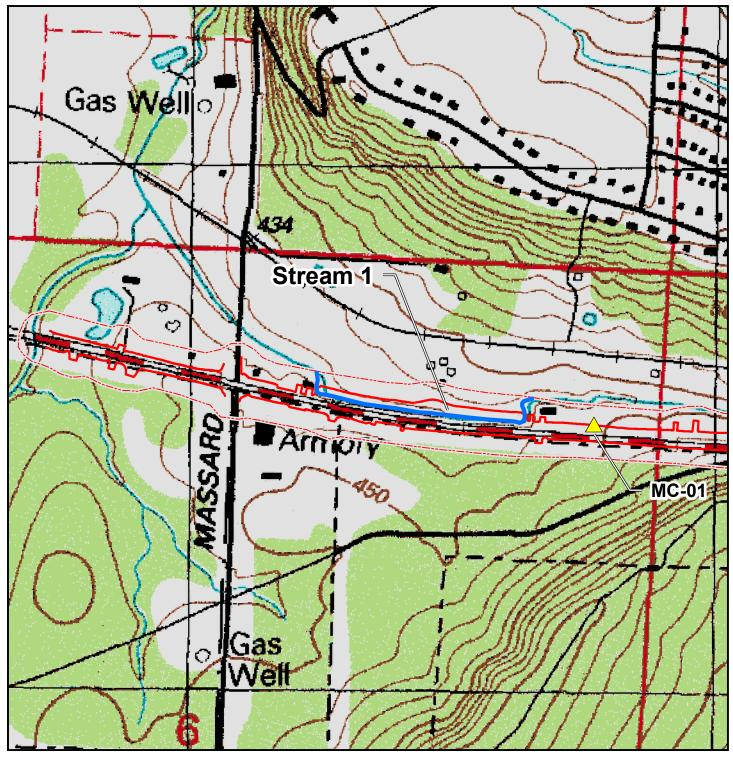
600

Legend

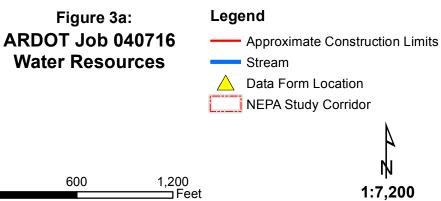
1,200 ____Feet



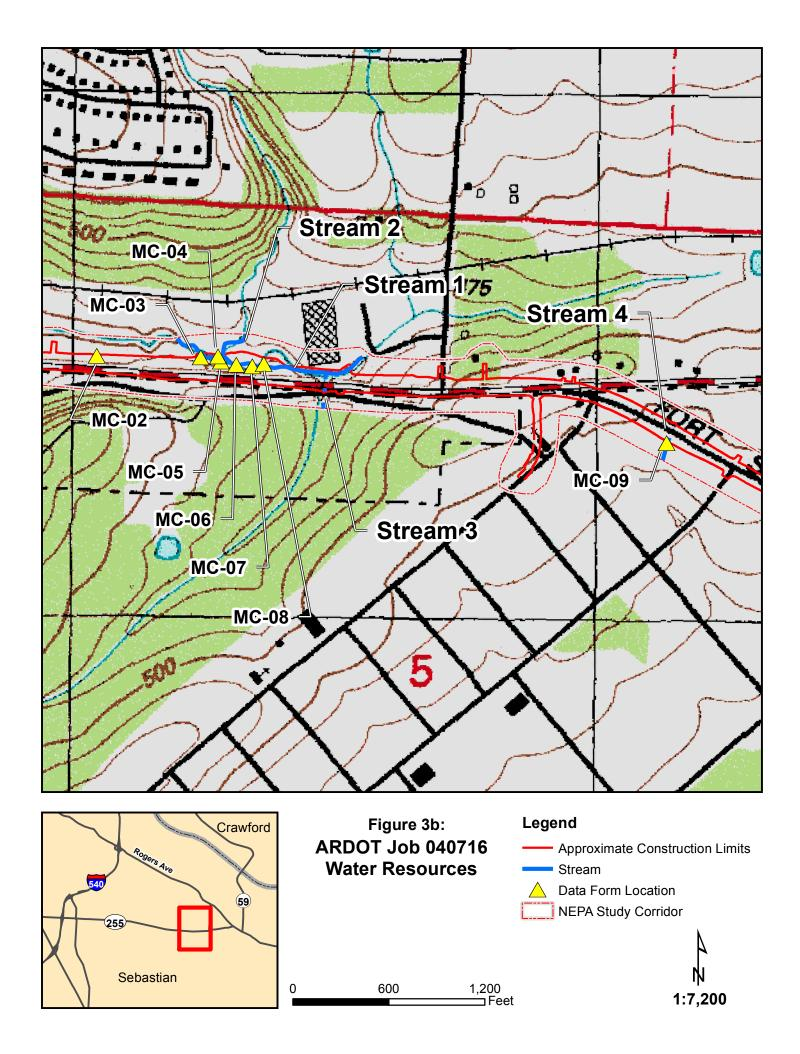


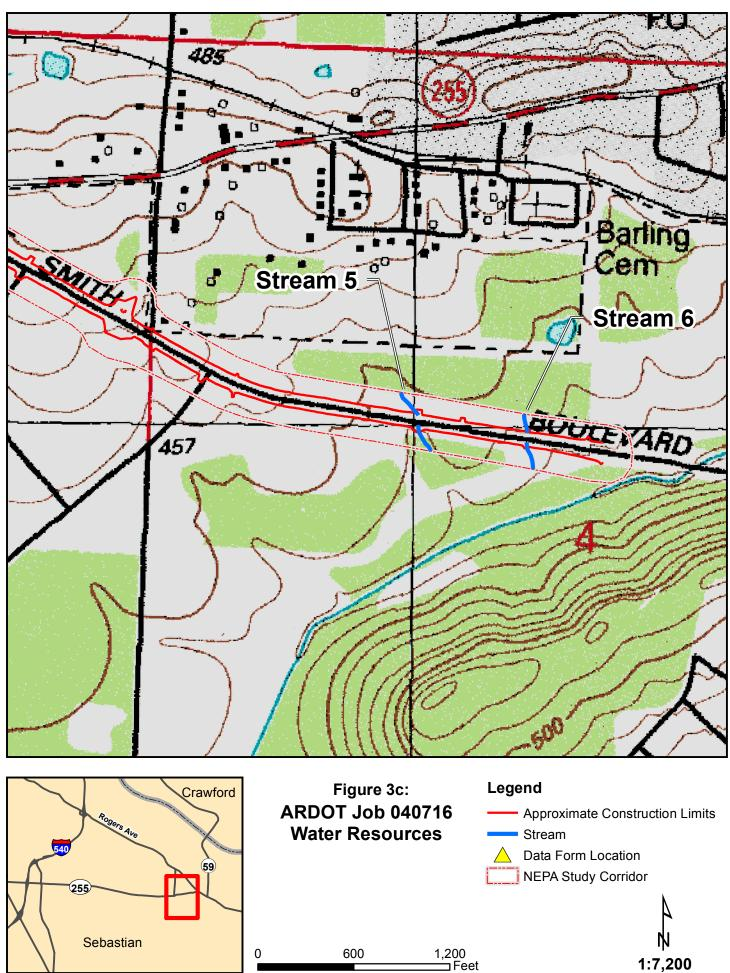




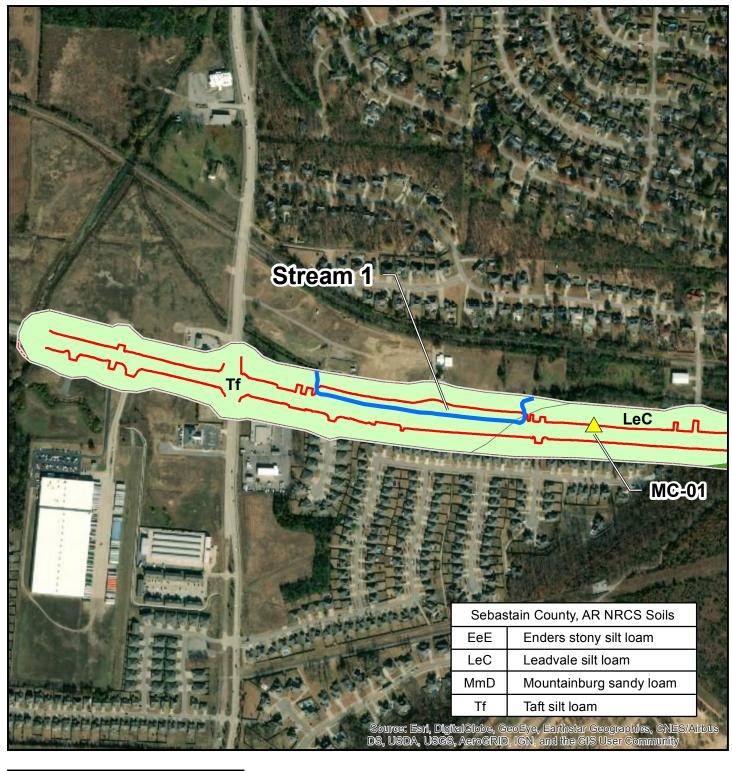




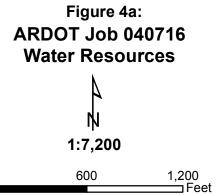




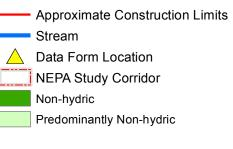
1:7,200

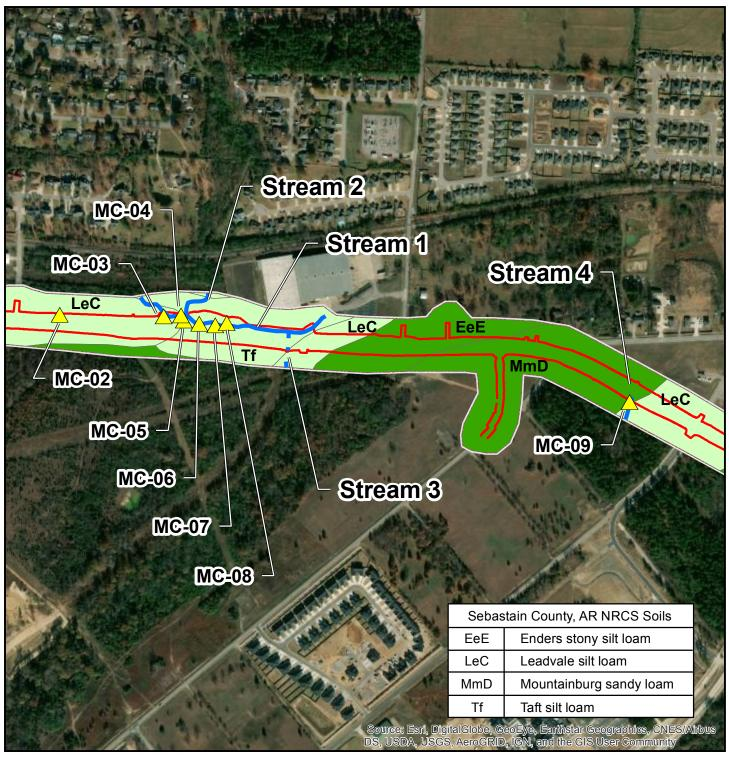









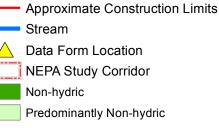


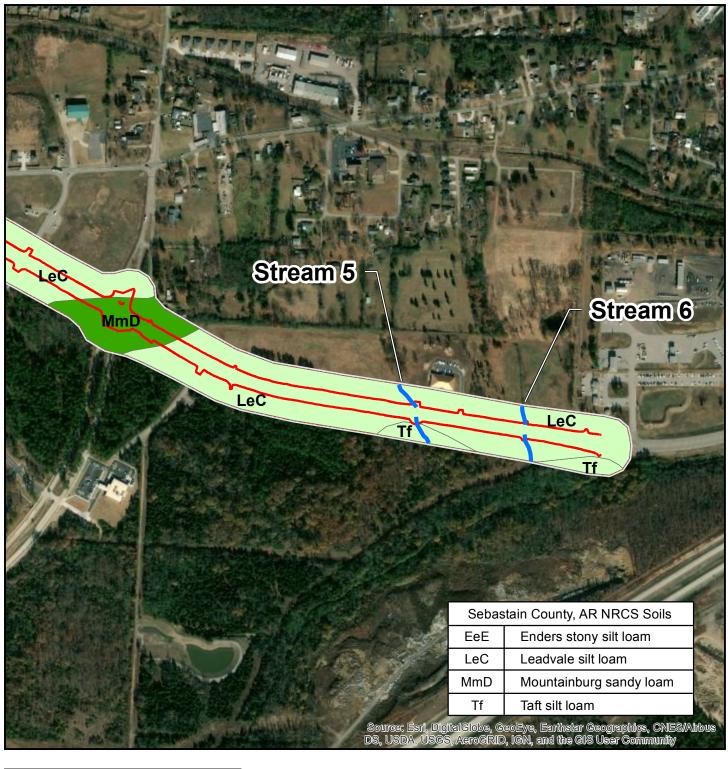




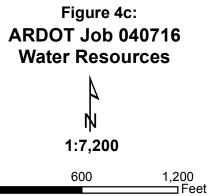




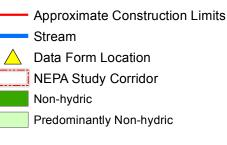








Legend



Wetland Findings and Stream Inventory Report

Appendix B

Data Forms and Photo Logs

Project/Site: Hwy. 255, Massard Creek to Hwy. 22	City/County: Barling, Sebastian County	Sampling Date: 15 Oct. 2018
Applicant/Owner: Arkansas Department of Transportation	State: AR	Sampling Point: MC-01
Investigator(s): Jonathan Martinez	Section, Township, Range: S6, T7N, R31W	
Landform (hillslope, terrace, etc.): Terrace	ocal relief (concave, convex, none): None	Slope (%): <u>2</u>
Subregion (LRR or MLRA): LRR N, MLRA 118A Lat: 35° 19' 23.79	"N Long: <u>94° 20' 02.05" W</u>	Datum: WGS84
Soil Map Unit Name: Leadvale silt loam	NWI classif	fication: Non-wet
Are climatic / hydrologic conditions on the site typical for this time of y	ear? Yes 🔽 No (If no, explain in	Remarks.)
Are Vegetation, Soil, or Hydrology significantly	y disturbed? Are "Normal Circumstances"	′ present? Yes 🔽 No
Are Vegetation, Soil, or Hydrology naturally p	roblematic? (If needed, explain any answ	vers in Remarks.)
SUMMARY OF FINDINGS – Attach site map showing	g sampling point locations, transect	s, important features, etc.

Hydrophytic Vegetation Present?	Yes 🖌	No		Is the Sampled Area			
Hydric Soil Present?	Yes	No	 	within a Wetland?	Yes	No	✓
Wetland Hydrology Present?	Yes	No	 				
Remarks: The area had received approximately 1 inch of rain over prior three days. The right-of-way adjacent to the highway had been recently cleared of vegetation.							


Wetland Hydrology Indicators:	Secondary Indicators (minimum of two required)
Primary Indicators (minimum of one is required; check all that apply)	Surface Soil Cracks (B6)
Primary Indicators (minimum of one is required; check all that apply)	 Sparsely Vegetated Concave Surface (B8) Drainage Patterns (B10) Moss Trim Lines (B16) Dry-Season Water Table (C2)
Field Observations:	
Surface Water Present? Yes No ✓ Depth (inches): 0 Water Table Present? Yes No ✓ Depth (inches): >16 Saturation Present? Yes No (includes capillary fringe)	Wetland Hydrology Present? Yes No
Describe Recorded Data (stream gauge, monitoring well, aerial photos, previous inspect	ions), if available:

VEGETATION (Four Strata) – Use scientific names of plants.

Sampling Point: MC-01

	Absolute	Dominant	Indicator	Dominance Test worksheet:
Tree Stratum (Plot size: 30 feet)		Species?	Status	
1. Ulmus americana	40	Yes	FACW	Number of Dominant Species That Are OBL, FACW, or FAC: 4 (A)
2. Fraxinus pennsylvanica	20	Yes	FACW	
				Total Number of Dominant
3. Prunus serotina	5	No	FACU	Species Across All Strata: 8 (B)
4. Juniperus virginiana	10	No	FACU	
5				Percent of Dominant Species
				That Are OBL, FACW, or FAC:(A/B)
6				Prevalence Index worksheet:
7				
	75	= Total Cov	er	Total % Cover of: Multiply by:
50% of total cover:37.5	20% of	total cover:	15	
Sapling/Shrub Stratum (Plot size: 15 feet)				FACW species <u>80</u> x 2 = <u>160</u>
1. Ulmus alata	15	Yes	FACU	FAC species x 3 = 30
	5			FACU species 85 x 4 = 340
2. Cornus florida		No	FACU	
3. Ligustrum sinense	20	Yes	FACU	UPL species X 5 =
4.				Column Totals: <u>175</u> (A) <u>530</u> (B)
5				Prevalence Index = B/A =3
6				Hydrophytic Vegetation Indicators:
7				1 - Rapid Test for Hydrophytic Vegetation
8				
0				2 - Dominance Test is >50%
- J	40			\checkmark 3 - Prevalence Index is ≤3.0 ¹
20		= Total Cov		4 - Morphological Adaptations ¹ (Provide supporting
50% of total cover: 20	20% of	total cover:	8	data in Remarks or on a separate sheet)
Herb Stratum (Plot size: 5 feet)				· · ·
1. Ligustrum sinense	10	Yes	FACU	Problematic Hydrophytic Vegetation ¹ (Explain)
2 Lonicera japonica	20	Yes	FACU	
3. Toxicodendron radicans	10	Yes	FAC	¹ Indicators of hydric soil and wetland hydrology must
				be present, unless disturbed or problematic.
4				Definitions of Four Vegetation Strata:
5				_
6				Tree – Woody plants, excluding vines, 3 in. (7.6 cm) or
				more in diameter at breast height (DBH), regardless of
7				height.
8				Sapling/Shrub – Woody plants, excluding vines, less
9				than 3 in. DBH and greater than or equal to 3.28 ft (1
10				m) tall.
11				
	40	Tatal Oas		Herb – All herbaceous (non-woody) plants, regardless of size, and woody plants less than 3.28 ft tall.
50% of total cover· 20		= Total Cov		or size, and woody plants less than 3.26 it tall.
	20% of	total cover:	0	Woody vine – All woody vines greater than 3.28 ft in
Woody Vine Stratum (Plot size: 30 feet)				height.
1. Berchemia scandens	20	Yes	FACW	
2.				
2				
S				
4				Hydrophytic
5				Vegetation
	20	= Total Cov	er	Present? Yes V No
50% of total cover: 10	20% of	total cover:	4	
Remarks: (Include photo numbers here or on a separate s				
	1000.)			

Profile Desc	ription: (Describe t	o the depth	needed to docun	nent the in	ndicator	or confirm	the absence	e of indicato	rs.)		
Depth	Matrix			x Features		2	_				
(inches)	Color (moist)	<u>%</u>	Color (moist)	%	Type ¹	_Loc ²	Texture		Remarks		
0-2	10YR 3/2	100				<u> </u>	silt loam				
2-4	10YR 4/2	100					silt loam				
4-16	7.5YR 5/6	100					scl*	20% grave	el/shale		
								<u> </u>			
								·			
								<u> </u>			
1							2	·			
Type: C=Co Hydric Soil	ncentration, D=Depl	etion, RM=R	educed Matrix, MS	S=Masked	Sand Gra	ains.			ng, M=Matrix oblematic H		- ³ .
Histosol			Dark Surface	(\$7)					10) (MLRA	-	5.
	vipedon (A2)		Polyvalue Be		ce (S8) (M	ILRA 147,			Redox (A16)		
Black Hi	•		Thin Dark Su				·	(MLRA 14			
	n Sulfide (A4)		Loamy Gleye		=2)		I		odplain Soils	; (F19)	
	Layers (A5)		Depleted Mat Redox Dark S		C)		,	(MLRA 13	6, 147) Dark Surfac	o (TE10)	
	ck (A10) (LRR N) I Below Dark Surface	e (A11)	Depleted Dark						n in Remarks		
· · ·	ark Surface (A12)	()	Redox Depre							-,	
	lucky Mineral (S1) (L	RR N,	Iron-Mangan		es (F12) (I	_RR N,					
	147, 148)		MLRA 13			C 400)	31	- Contract of the			1
	leyed Matrix (S4) edox (S5)		Umbric Surfa						/drophytic ve logy must be		10
	Matrix (S6)		Red Parent N						ed or problen		
	ayer (if observed):				, ,		1				
Туре:			_								
Depth (ind	ches):		_				Hydric Soi	il Present?	Yes	No No	<u>~</u>
Remarks:	viction for ailty along k										
"s c i - abbre	viation for silty clay lo	Dam									



-			
Desc	<u> </u>	tia	n
Dest			

General landscape around the observation point.



Project/Site: Hwy. 255, Massard Creek to Hwy. 22	City/County: Barling, Sebastian County	Sampling Date: 15 Oct. 2018				
Applicant/Owner: Arkansas Department of Transportation	State: AR	_ Sampling Point: MC-02				
Investigator(s): Jonathan Martinez	Section, Township, Range: <u>S5, T7N, R31W</u>					
Landform (hillslope, terrace, etc.): Terrace	ocal relief (concave, convex, none): <u>None</u>	Slope (%): <u>2</u>				
Subregion (LRR or MLRA): LRR N, MLRA 118A Lat: 35° 19' 23.44	"N Long: <u>94° 19' 51.14" W</u>	Datum: WGS84				
Soil Map Unit Name: Leadvale silt loam	NWI classifica	tion: Non-wet				
Are climatic / hydrologic conditions on the site typical for this time of y	ear? Yes 🗾 No (If no, explain in Re	marks.)				
Are Vegetation, Soil, or Hydrology significantly	y disturbed? Are "Normal Circumstances" pr	esent? Yes 🔽 No				
Are Vegetation, Soil, or Hydrology naturally pr	roblematic? (If needed, explain any answers	s in Remarks.)				
SUMMARY OF FINDINGS – Attach site map showing sampling point locations, transects, important features, etc.						

Hydrophytic Vegetation Present? Hydric Soil Present? Wetland Hydrology Present?	Yes Yes Yes	No No No	Is the Sampled Area within a Wetland?	Yes No	<u> </u>
Remarks: The area had received approximately	1 inch of rain ov	er prior three days.	•		

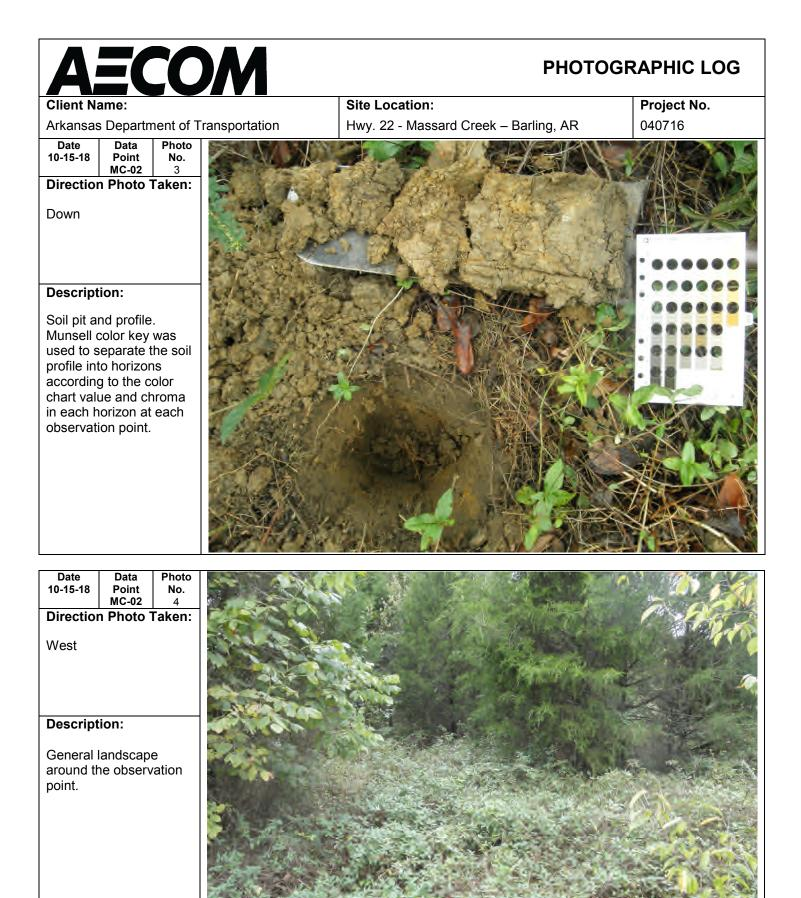
Wetland Hydrology Indicators:	Secondary Indicators (minimum of two required)
Primary Indicators (minimum of one is required; check all that apply)	Surface Soil Cracks (B6)
 Surface Water (A1) High Water Table (A2) Saturation (A3) Water Marks (B1) Sediment Deposits (B2) Drift Deposits (B3) Algal Mat or Crust (B4) Iron Deposits (B5) Inundation Visible on Aerial Imagery (B7) Aquatic Fauna (B13) 	 Sparsely Vegetated Concave Surface (B8) Drainage Patterns (B10) Moss Trim Lines (B16) Dry-Season Water Table (C2)
Field Observations: Surface Water Present? Yes No _ Depth (inches):0 Water Table Present? Yes No _ Depth (inches):16 Saturation Present? Yes No _ Depth (inches):16 (includes capillary fringe) Describe Recorded Data (stream gauge, monitoring well, aerial photos, previous inspect Remarks:	Wetland Hydrology Present? Yes No tions), if available:

VEGETATION (Four Strata) – Use scientific names of plants.

Sampling Point: MC-02

	Absolute	Dominant	Indicator	Dominance Test worksheet:
Tree Stratum (Plot size: 30 feet)		Species?	Status	Number of Dominant Species
1. Fraxinus pennsylvanica	10	Yes	FACW	That Are OBL, FACW, or FAC: (A)
2. Prunus serotina	5	No	FACU	
3. Juniperus virginiana	15	Yes	FACU	Total Number of Dominant Species Across All Strata: 4 (B)
4. Diospyros virginiana	5	No	FAC	Species Across All Strata: (B)
				Percent of Dominant Species
5		·		That Are OBL, FACW, or FAC:25% (A/B)
6				Prevalence Index worksheet:
7		·		Total % Cover of: Multiply by:
		= Total Cov		
50% of total cover:	20% of	total cover:	7	OBL species $0 \times 1 = 0$
Sapling/Shrub Stratum (Plot size: 15 feet)				FACW species $x = x = x$
1Juniperus virginiana	5	Yes	FACU	FAC species $x_3 = $
2				FACU species x 4 = 380
3				UPL species x 5 =
				Column Totals:(A)(A)(B)
4				
5		•		Prevalence Index = B/A =3.8
6				Hydrophytic Vegetation Indicators:
7				1 - Rapid Test for Hydrophytic Vegetation
8				2 - Dominance Test is >50%
9				3 - Prevalence Index is ≤3.0 ¹
	5	= Total Cov	er	
50% of total cover: 2.5		total cover:		4 - Morphological Adaptations ¹ (Provide supporting
Herb Stratum (Plot size: 5 feet)				data in Remarks or on a separate sheet)
1. Rubus argutus	50	Yes	FACU	Problematic Hydrophytic Vegetation ¹ (Explain)
2. Lonicera japonica	20	Yes	FACU	
				¹ Indicators of hydric soil and wetland hydrology must
3				be present, unless disturbed or problematic.
4				Definitions of Four Vegetation Strata:
5				Trans Manda de la transferida de la completi
6				Tree – Woody plants, excluding vines, 3 in. (7.6 cm) or more in diameter at breast height (DBH), regardless of
7				height.
8				
9				Sapling/Shrub – Woody plants, excluding vines, less
				than 3 in. DBH and greater than or equal to 3.28 ft (1 m) tall.
10				,
11	70			Herb – All herbaceous (non-woody) plants, regardless
25		= Total Cov		of size, and woody plants less than 3.28 ft tall.
50% of total cover: <u>35</u>	20% of	total cover:	14	Woody vine – All woody vines greater than 3.28 ft in
Woody Vine Stratum (Plot size: 30 feet)				height.
1				
2				
3				
4				
5				Hydrophytic Vegetation
		= Total Cov	or	Present? Yes No V
50% of total cover: <u>0</u>				
Remarks: (Include photo numbers here or on a separate s	neet.)			

	cription: (Describe t	o the dep				or confirm	the absence	of indicator	's.)	
Depth (inches)	<u>Matrix</u> Color (moist)	%	Color (moist)	<u>k Features</u> %	Type ¹	Loc ²	Texture		Remarks	
<u>(inclies)</u> 0-2	10YR 3/2	100			<u> </u>		silt loam		I CITICI NS	
2-16	10YR 5/4	90	10YR 4/6	10			silty clay	10% grave		
¹ Type: C=C	oncentration, D=Depl	etion, RM=	Reduced Matrix, MS	=Masked	Sand Gra	ains.	² Location: P	L=Pore Linin	q, M=Matrix	
Hydric Soil			· · ·					ators for Pro		
Histoso	l (A1)		Dark Surface	(S7)			2	cm Muck (A	10) (MLRA	147)
Histic E	pipedon (A2)		Polyvalue Bel	low Surfac	ce (S8) (M	ILRA 147,	148) (oast Prairie	Redox (A16)
Black H	istic (A3)		Thin Dark Su	rface (S9)	(MLRA 1	47, 148)		(MLRA 147	[,] 148)	
Hydroge	en Sulfide (A4)		Loamy Gleye	d Matrix (I	-2)		F	Piedmont Floo	odplain Soils	s (F19)
	d Layers (A5)		Depleted Mat					(MLRA 136		
	uck (A10) (LRR N)		Redox Dark S					ery Shallow		
	d Below Dark Surface	(A11)	Depleted Dar					Other (Explair	n in Remarks	s)
	ark Surface (A12)		Redox Depre							
	Mucky Mineral (S1) (L	RR N,	Iron-Mangane		es (F12) (I	LRR N,				
	A 147, 148)		MLRA 136			C 100)	31.00	licators of bu	مريد فالمعام	actation one
	Gleyed Matrix (S4) Redox (S5)		Umbric Surface					licators of hy etland hydrolo		0
	d Matrix (S6)		Red Parent N					less disturbe	05	•
	Layer (if observed):					A 127, 147) un 1			
51 —								Drocont2	Vaa	
Depth (in	cnes):						Hydric Soil	Present?	Yes	No
Remarks:										



Project/Site: Hwy. 255, Massard Creek to Hwy. 22	City/County: Barling, Sebastian County	Sampling Date: 15 Oct. 2018				
Applicant/Owner: Arkansas Department of Transportation	State: AR	Sampling Point: MC-03				
Investigator(s): Jonathan Martinez	Section, Township, Range: <u>S5, T7N, R31W</u>					
	ocal relief (concave, convex, none): <u>None</u>	Slope (%): <u>2</u>				
Subregion (LRR or MLRA): LRR N, MLRA 118A Lat: 35° 19' 23.50	"N Long: 94° 19' 43.25" W	Datum: WGS84				
Soil Map Unit Name: Leadvale silt loam	NWI classifie	cation: Non-wet				
Are climatic / hydrologic conditions on the site typical for this time of ye	ear? Yes 🔽 No (If no, explain in F	Remarks.)				
Are Vegetation, Soil, or Hydrology significantly	y disturbed? Are "Normal Circumstances"	present? Yes 🗾 No				
Are Vegetation, Soil, or Hydrology naturally pr	roblematic? (If needed, explain any answe	ers in Remarks.)				
SUMMARY OF FINDINGS – Attach site map showing sampling point locations, transects, important features, etc.						

Hydrophytic Vegetation Present? Hydric Soil Present? Wetland Hydrology Present?	Yes Yes Yes	No No No	Is the Sampled Area within a Wetland?	Yes	No
Remarks: The area had received approximately	[,] 1 inch of rain c	over prior three days.			

Wetland Hydrology Indicators:	Secondary Indicators (minimum of two required)
Primary Indicators (minimum of one is required; check all that apply)	Surface Soil Cracks (B6)
Surface Water (A1) True Aquatic Plants (B14) High Water Table (A2) Hydrogen Sulfide Odor (C1) Saturation (A3) Oxidized Rhizospheres on Living Water Marks (B1) Presence of Reduced Iron (C4) Sediment Deposits (B2) Recent Iron Reduction in Tilled Sc Drift Deposits (B3) Thin Muck Surface (C7) Algal Mat or Crust (B4) Other (Explain in Remarks) Iron Deposits (B5) Inundation Visible on Aerial Imagery (B7) Water-Stained Leaves (B9) Aquatic Fauna (B13)	Dry-Season Water Table (C2)
Field Observations:	
Surface Water Present? Yes No <u>v</u> Depth (inches): 0	
Water Table Present? Yes No V Depth (inches): >16	
Saturation Present? Yes <u>No</u> Depth (inches): <u>>16</u> (includes capillary fringe)	Wetland Hydrology Present? Yes No
(includes capillary milige)	
Describe Recorded Data (stream gauge, monitoring well, aerial photos, previous inspec	tions), if available:

VEGETATION (Four Strata) – Use scientific names of plants.

Sampling Point: MC-03

	Absolute	Dominant	Indicator	Dominance Test worksheet:
Tree Stratum (Plot size: 30 feet)				Number of Dominant Species
_{1.} Pyrus calleryana	10	Yes	*NI	That Are OBL, FACW, or FAC: (A)
2. Celtis laevigata	5	Yes	FACW	
3. Gleditsia triacanthos	5	Yes	FAC	Total Number of Dominant Species Across All Strata:9(B)
4. Ulmus americana	5	Yes	FACW	Species Across Air Strata. (D)
				Percent of Dominant Species
5				That Are OBL, FACW, or FAC:(A/B)
6				Prevalence Index worksheet:
7				Total % Cover of:Multiply by:
		= Total Cov		0 0
50% of total cover: <u>12.5</u>	20% of	total cover:	5	OBL species 20 x 1 = 40
Sapling/Shrub Stratum (Plot size: 15 feet)				FACW species X Z =
1Ulmus alata	15	Yes	FACU	FAC species X 3 =
2. Cornus florida	5	No	FACU	FACU species $x 4 = 0$
3Ligustrum sinense	10	Yes	FACU	UPL species x 5 =0
4. Rhus glabra	15	Yes	*NI	Column Totals: <u>120</u> (A) <u>435</u> (B)
5				2.6
				Prevalence Index = B/A =3.6
6				Hydrophytic Vegetation Indicators:
7				1 - Rapid Test for Hydrophytic Vegetation
8				2 - Dominance Test is >50%
9				$_$ 3 - Prevalence Index is $\leq 3.0^1$
		= Total Cov		4 - Morphological Adaptations ¹ (Provide supporting
50% of total cover: 22.5	20% of	total cover:	9	data in Remarks or on a separate sheet)
Herb Stratum (Plot size: 5 feet)				Problematic Hydrophytic Vegetation ¹ (Explain)
1. Lonicera japonica	50	Yes	FACU	
2. Rubus argutus	20	Yes	FACU	1
3. Nekemias arborea	10	No	FACW	¹ Indicators of hydric soil and wetland hydrology must be present, unless disturbed or problematic.
4. Sorghum halepense	5	No	FACU	
5				Definitions of Four Vegetation Strata:
				Tree – Woody plants, excluding vines, 3 in. (7.6 cm) or
b				more in diameter at breast height (DBH), regardless of
7				height.
8				Sapling/Shrub – Woody plants, excluding vines, less
9				than 3 in. DBH and greater than or equal to 3.28 ft (1
10				m) tall.
11				Herb – All herbaceous (non-woody) plants, regardless
	85	= Total Cov		of size, and woody plants less than 3.28 ft tall.
50% of total cover: <u>42.5</u>	20% of	total cover:	17	Woody vine – All woody vines greater than 3.28 ft in
Woody Vine Stratum (Plot size: 30 feet)				height.
1				
2.				
3				
4 5				Hydrophytic
J		Tatal Oas		Vegetation Present? Yes No _
50% of total cover: 0		= Total Cov total cover:		
	_			
Remarks: (Include photo numbers here or on a separate sl *NI - not identified with wetland indicator status by USDA NI				

Hydric Soil Indicators:	m
0-1 10YR 3/2 100 silt loa 2-16 10YR 5/4 100 silt loa	m
¹ Type: C=Concentration, D=Depletion, RM=Reduced Matrix, MS=Masked Sand Grains. ² Locatio Hydric Soil Indicators:	m 20% gravel/shale
Hydric Soil Indicators:	
Hydric Soil Indicators:	
Histic Epipedon (A2) Polyvalue Below Surface (S8) (MLRA 147, 148)	n: PL=Pore Lining, M=Matrix. ndicators for Problematic Hydric Soils ³ : 2 cm Muck (A10) (MLRA 147) Coast Prairie Redox (A16)
Black Histic (A3) Thin Dark Surface (S9) (MLRA 147, 148) Hydrogen Sulfide (A4) Loamy Gleyed Matrix (F2) Stratified Layers (A5) Depleted Matrix (F3) 2 cm Muck (A10) (LRR N) Redox Dark Surface (F6) Depleted Below Dark Surface (A11) Depleted Dark Surface (F7)	(MLRA 147, 148) Piedmont Floodplain Soils (F19) (MLRA 136, 147) Very Shallow Dark Surface (TF12) Other (Explain in Remarks)
 Thick Dark Surface (A12) Sandy Mucky Mineral (S1) (LRR N, MLRA 147, 148) Sandy Gleyed Matrix (S4) Sandy Redox (S5) Stripped Matrix (S6) Red Parent Material (F21) (MLRA 127, 147) 	³ Indicators of hydrophytic vegetation and wetland hydrology must be present, unless disturbed or problematic.
Restrictive Layer (if observed): Hydric Type:	Soil Present? Yes No

AECOM	PHOTOGE	RAPHIC LOG
Client Name:	Site Location:	Project No.
Arkansas Department of Transportation	Hwy.22 - Massard Creek – Barling, AR	040716
Date 10-15-18Data Point MC-03Photo No. 5Direction Photo Taken: DownDown		
Description: Soil pit and profile. Munsell color key was used to separate the soil profile into horizons according to the color chart value and chroma in each horizon at each observation point.		



Project/Site: Hwy. 255, Massard Creek to Hwy. 22	City/County: Barling, Sebasti	an County Sa	mpling Date:	16 Oct. 2018
Applicant/Owner: Arkansas Department of Transportation		State: AR S	Sampling Point:	MC-04
Investigator(s): Jonathan Martinez	_ Section, Township, Range:			
Landform (hillslope, terrace, etc.):L	ocal relief (concave, convex, n		Slope	(%): <u>2</u>
Subregion (LRR or MLRA): LRR N, MLRA 118A Lat: 35° 19' 23.59	•" N Long: <u>94</u>	° 19' 41.95" W	Datum: \	WGS84
Soil Map Unit Name: Taft silt loam		NWI classification	n: Non-wet	
Are climatic / hydrologic conditions on the site typical for this time of y	ear? Yes 🖌 No	(If no, explain in Rema	arks.)	
Are Vegetation, Soil, or Hydrology significantl	y disturbed? Are "Norm	al Circumstances" prese	ent? Yes 🔽	No
Are Vegetation, Soil, or Hydrology naturally p	roblematic? (If needed,	explain any answers in	n Remarks.)	
SUMMARY OF FINDINGS – Attach site map showin	g sampling point locat	ions, transects, in	nportant feat	tures, etc.

Hydrophytic Vegetation Present? Hydric Soil Present? Wetland Hydrology Present?	Yes Yes Yes	No No No	Is the Sampled Area within a Wetland?	Yes No
Remarks: The area had received approximately	1 inch of rain	over prior three days.		


Wetland Hydrology Indicators:	Secondary Indicators (minimum of two required)
Primary Indicators (minimum of one is required; check all that apply)	Surface Soil Cracks (B6)
	 Sparsely Vegetated Concave Surface (B8) Drainage Patterns (B10) Moss Trim Lines (B16) Dry-Season Water Table (C2)
Field Observations:	
Surface Water Present? Yes <u>No</u> Depth (inches): 0	
Water Table Present? Yes No _ ✓ Depth (inches): >16	
Saturation Present? Yes No Depth (inches): >16 (includes capillary fringe)	Wetland Hydrology Present? Yes No
Saturation Present? Yes No V Depth (inches): >16	, , , , , , , , , , , , , , , , , , , ,

VEGETATION (Four Strata) – Use scientific names of plants.

Sampling Point: MC-04

	Absolute	Dominant	Indicator	Dominance Test worksheet:
Tree Stratum (Plot size: 30 feet)	% Cover			Number of Dominant Species
1. Acer saccharinum	15	Yes	FACW	That Are OBL, FACW, or FAC: (A)
2. Diospyros virginiana	5	Yes	FAC	
3. Ligustrum sinense	5	Yes	FACU	Total Number of Dominant
3. Ligusti uni sinense		165	FACU	Species Across All Strata:6 (B)
4				Percent of Dominant Species
5				That Are OBL, FACW, or FAC: 33.33% (A/B)
6				
				Prevalence Index worksheet:
7				Total % Cover of:Multiply by:
		= Total Cov		
50% of total cover:12.5	20% of	total cover	5	OBL species 0 $x = 0$ EACW species 20 $x = 40$
Sapling/Shrub Stratum (Plot size: 15 feet)				ACW species XZ =
1. Fraxinus pennsylvanica	5	No	FACW	FAC species X 3 = 45
2. Diospyros virginiana	5	No	FAC	FACU species x 4 =680
3. Gleditsia triacanthos	5	No	FAC	UPL species 0 x 5 = 0
	-	·		205 705
4. Ligustrum sinense	20	Yes	FACU	Column Totals: <u>205</u> (A) <u>765</u> (B)
5				Provalance Index = P/A = 3.7
6				
				Hydrophytic Vegetation Indicators:
7		·		1 - Rapid Test for Hydrophytic Vegetation
8				2 - Dominance Test is >50%
9				3 - Prevalence Index is ≤3.0 ¹
	35	= Total Cov	er	
50% of total cover:17.5		total cover		4 - Morphological Adaptations ¹ (Provide supporting
Herb Stratum (Plot size: 5 feet)				data in Remarks or on a separate sheet)
	00	Vee		Problematic Hydrophytic Vegetation ¹ (Explain)
1. Rubus argutus	80	Yes	FACU	
2. Sorghum halepense	30	Yes	FACU	¹ Indicators of hydric soil and wotland hydrology must
_{3.} _Lonicera japonica	20	No	FACU	¹ Indicators of hydric soil and wetland hydrology must be present, unless disturbed or problematic.
4 Ligustrum sinense	10	No	FACU	
5. Sicyos angulatus	5	No	FACU	Definitions of Four Vegetation Strata:
				Tree – Woody plants, excluding vines, 3 in. (7.6 cm) or
6		·		more in diameter at breast height (DBH), regardless of
7				height.
8				
q				Sapling/Shrub – Woody plants, excluding vines, less
10				than 3 in. DBH and greater than or equal to 3.28 ft (1 m) tall.
10				
11		·		Herb – All herbaceous (non-woody) plants, regardless
	145	= Total Cov	er	of size, and woody plants less than 3.28 ft tall.
50% of total cover: 72.5	20% of	total cover:	29	
Woody Vine Stratum (Plot size: 30 feet)				Woody vine – All woody vines greater than 3.28 ft in height.
· · · · · · · · · · · · · · · · · · ·				
1				
2				
3				
4				The days in boot in
5				Hydrophytic Vegetation
		Tatal Oa		Present? Yes No V
		= Total Cov		
50% of total cover: <u>0</u>		total cover		
Remarks: (Include photo numbers here or on a separate s	heet.)			

Profile Des	cription: (Describe	to the depth	needed to docur	nent the i	ndicator o	or confirm	the absence of indicators.)	
Depth	Matrix		Redo	x Features	6			
(inches)	Color (moist)		Color (moist)		_Type ¹	Loc ²	Texture Remarks	
0-2	10YR 3/2	100					silt loam	
2-16	10YR 4/3	100					silt loam	
								_
								_
		·						
								_
		·						
		·						
	concentration, D=Dep	lotion DM D	Poducod Matrix M	E Mackad	Sond Cr	ainc	² Location: PL=Pore Lining, M=Matrix.	
Hydric Soil				J=IVIdSKEU	Sanu Gra	1115.	Indicators for Problematic Hydric Soils ³ :	
Histoso			Dark Surface	(57)			2 cm Muck (A10) (MLRA 147)	
	pipedon (A2)		Polyvalue Be		се (S8) (N	11 RA 147		
	listic (A3)		Thin Dark Su				(MLRA 147, 148)	
	en Sulfide (A4)		Loamy Gleye			47, 140)	Piedmont Floodplain Soils (F19)	
	d Layers (A5)		Depleted Ma)		(MLRA 136, 147)	
	uck (A10) (LRR N)		Redox Dark		6)		Very Shallow Dark Surface (TF12)	
	d Below Dark Surface	e (A11)	Depleted Da				Other (Explain in Remarks)	
Thick D	ark Surface (A12)		Redox Depre	essions (F8	3)			
Sandy M	Mucky Mineral (S1) (L	_RR N,	Iron-Mangan	ese Masse	es (F12) (I	LRR N,		
MLR	A 147, 148)		MLRA 13	6)				
	Gleyed Matrix (S4)		Umbric Surfa				³ Indicators of hydrophytic vegetation and	
	Redox (S5)		Piedmont Flo	•				
	d Matrix (S6)		Red Parent N	Material (F	21) (MLR	A 127, 147) unless disturbed or problematic.	
Restrictive	Layer (if observed):							
Туре:			_					
Depth (in	iches):		_				Hydric Soil Present? Yes No	-
Remarks:								
The soil ma	pped darker and more	e uniform tha	an the Taft series d	lescription,	, possibly	Leadvale in	nclusion.	





Project/Site: Hwy. 255, Massard Creek to Hwy. 22	City/County: Barling, Sebastia	in County Si	ampling Date:	16 Oct. 2018
Applicant/Owner: Arkansas Department of Transportation		State: AR	Sampling Point:	MC-05
Investigator(s): Jonathan Martinez	Section, Township, Range: St			
Landform (hillslope, terrace, etc.): Terrace	ocal relief (concave, convex, no	ne): None	Slope	e (%): <u>2</u>
Subregion (LRR or MLRA): LRR N, MLRA 118A Lat: 35° 19' 23.29)" N Long: <u>94</u> °	19' 41.74" W	Datum:	WGS84
Soil Map Unit Name: Taft silt loam		NWI classificati	on: Non-wet	
Are climatic / hydrologic conditions on the site typical for this time of y	ear? Yes 🖌 No	(If no, explain in Rem	narks.)	
Are Vegetation, Soil, or Hydrology significantI	y disturbed? Are "Norma	I Circumstances" pres	sent? Yes 🗾	, No
Are Vegetation, Soil, or Hydrology naturally p	roblematic? (If needed,	explain any answers i	in Remarks.)	
SUMMARY OF FINDINGS – Attach site map showin	g sampling point locatio	ons, transects, i	mportant fea	atures, etc.

Hydrophytic Vegetation Present? Hydric Soil Present? Wetland Hydrology Present?	Yes Yes Yes	No No No	Is the Sampled Area within a Wetland?	Yes No
Remarks: The area had received approximately	1 inch of rain ov	ver prior three days.		

Wetland Hydrology Indicators:	Secondary Indicators (minimum of two required)
Primary Indicators (minimum of one is required; check all that apply)	Surface Soil Cracks (B6)
Surface Water (A1) True Aquatic Plants (B14)	Sparsely Vegetated Concave Surface (B8)
High Water Table (A2) Hydrogen Sulfide Odor (C1)	Drainage Patterns (B10)
Saturation (A3) Oxidized Rhizospheres on Living F	Roots (C3) Moss Trim Lines (B16)
Water Marks (B1) Presence of Reduced Iron (C4)	Dry-Season Water Table (C2)
Sediment Deposits (B2) Recent Iron Reduction in Tilled So	ils (C6) Crayfish Burrows (C8)
Drift Deposits (B3) Thin Muck Surface (C7)	Saturation Visible on Aerial Imagery (C9)
Algal Mat or Crust (B4) Other (Explain in Remarks)	Stunted or Stressed Plants (D1)
Iron Deposits (B5)	Geomorphic Position (D2)
Inundation Visible on Aerial Imagery (B7)	Shallow Aquitard (D3)
Water-Stained Leaves (B9)	Microtopographic Relief (D4)
Aquatic Fauna (B13)	FAC-Neutral Test (D5)
Field Observations:	
Surface Water Present? Yes No 🖌 Depth (inches):0	
Water Table Present? Yes No 🖌 Depth (inches): >16	
Saturation Present? Yes No Ver Depth (inches): >16 (includes capillary fringe)	Wetland Hydrology Present? Yes No
Describe Recorded Data (stream gauge, monitoring well, aerial photos, previous inspections), if available:	
Remarks: Adjacent to a perennial stream (Stream 1) with moderate flow on the south bank across from the connection of an intermittent stream (Stream 2) with low flow. Stream 1 has rock, gravel, clay substrate, with large pool where Stream 2 enters, average depth 5-10 inches with deeper pools. Stream two has gravel and clay substrate, average depth 4-8 inches. The OHWM approximately 1 foot from stream bottom. Soil pit was dug approximately 6 feet from stream and the channel was incised approximately 2 feet at this location.	

· · · · · · · · · · · · · · · · ·	Abaaluta	Deminort	Indiantar	
Tree Stratum (Plot size: 30 feet)	Absolute % Cover	Dominant Species?		Dominance Test worksheet:
1. Carya cordiformis	5	No	FACU	Number of Dominant Species That Are OBL EACW or EAC: 6 (A)
	-	·		That Are OBL, FACW, or FAC:6 (A)
2. Quercus shumardii	5	No	FAC	Total Number of Dominant
3. Diospyros virginiana	10	Yes	FAC	Species Across All Strata: 9 (B)
4. Ulmus americana	10	Yes	FACW	
5				Percent of Dominant Species
6				That Are OBL, FACW, or FAC:(A/B)
		·		Prevalence Index worksheet:
7				Total % Cover of:Multiply by:
		= Total Cov		
50% of total cover: <u>15</u>	20% of	total cover:	6	
Sapling/Shrub Stratum (Plot size: 15 feet)				FACW species $x z = $
1. Fraxinus pennsylvanica	15	Yes	FACW	FAC species x 3 =0
2. Ulmus americana	5	No	FACW	FACU species x 4 =
3. Ilex vomitoria	10	Yes	FAC	UPL species 0 x 5 = 0
		·		
4. Ligustrum sinense	20	Yes	FACU	Column Totals: (A) (B)
5				Dravalanca Inday D/A 0
6				Prevalence Index = B/A =
				Hydrophytic Vegetation Indicators:
7		·		1 - Rapid Test for Hydrophytic Vegetation
8				✓ 2 - Dominance Test is >50%
9				3 - Prevalence Index is ≤3.0 ¹
	50	= Total Cov	er	4 - Morphological Adaptations ¹ (Provide supporting
50% of total cover: 25	20% of	total cover:	10	
Herb Stratum (Plot size: 5 feet)				data in Remarks or on a separate sheet)
1. Solidago canadensis	40	Yes	FACU	Problematic Hydrophytic Vegetation ¹ (Explain)
2. Rubus argutus	30	Yes	FACU	
				¹ Indicators of hydric soil and wetland hydrology must
3. Lonicera japonica	20	No	FACU	be present, unless disturbed or problematic.
4. Microstegium vimineum	40	Yes	FAC	Definitions of Four Vegetation Strata:
5. Hypericum hypericoides	10	No	FACU	Deminitions of Four Vegetation Strata.
				Tree – Woody plants, excluding vines, 3 in. (7.6 cm) or
6		·		more in diameter at breast height (DBH), regardless of
/				height.
8				Sapling/Shrub – Woody plants, excluding vines, less
9				than 3 in. DBH and greater than or equal to 3.28 ft (1
10				m) tall.
11.				
	140	= Total Cov		Herb – All herbaceous (non-woody) plants, regardless of size, and woody plants less than 3.28 ft tall.
50% of total cover: 70		total cover:		or size, and woody plants less than 5.20 it tail.
	20% 0	total cover:		Woody vine – All woody vines greater than 3.28 ft in
Woody Vine Stratum (Plot size: 30 feet)				height.
1. Smilax rotundifolia	10	Yes	FAC	
2				
3				
4		· <u> </u>		Hydrophytic
5		·		Vegetation
		= Total Cov		Present? Yes V No
50% of total cover: <u>5</u>	20% of	total cover:	2	
Remarks: (Include photo numbers here or on a separate s	heet.)			

Profile Desc	ription: (Describe	o the dep	th needed to docun	nent the i	ndicator	or confirm	the absence	e of indicators.)	
Depth	Matrix			x Feature					
(inches)	Color (moist)		Color (moist)	%	<u>Type¹</u>	_Loc ²	Texture	Remarks	
0-1	10YR 3/2	100					silt loam	·	
1-9	10YR 4/3	100					scl*		
9-12	10YR 3/1	100					scl*	10% gravel/shale	
12-16	10YR 5/3	90	10YR 3/6	10			silty clay		
		<u> </u>							
1	·						2		
Hydric Soil I		etion, RM	=Reduced Matrix, MS	S=Masked	Sand Gra	ains.		PL=Pore Lining, M=Matrix. ators for Problematic Hydric Soils	s ³ .
Histosol			Dark Surface	(\$7)				2 cm Muck (A10) (MLRA 147)	5.
	vipedon (A2)		Polyvalue Be		ce (S8) (N	ILRA 147,		Coast Prairie Redox (A16)	
Black Hi	stic (A3)		Thin Dark Su					(MLRA 147, 148)	
	n Sulfide (A4)		Loamy Gleye		F2)		I	Piedmont Floodplain Soils (F19)	
	Layers (A5)		Depleted Mat				,	(MLRA 136, 147) Very Shallow Dark Surface (TF12)	
	ck (A10) (LRR N) I Below Dark Surface	e (A11)	Redox Dark S					Other (Explain in Remarks)	
·	irk Surface (A12)	, (, (,),	Redox Depre						
	lucky Mineral (S1) (L	.RR N,	Iron-Mangan			LRR N,			
	147, 148)		MLRA 13				2		
	leyed Matrix (S4)		Umbric Surfa					dicators of hydrophytic vegetation ar	nd
	edox (S5) Matrix (S6)		Piedmont Flo	•				etland hydrology must be present, nless disturbed or problematic.	
	ayer (if observed):					A 127, 147	, u	liess distarbed of problematic.	
	J								
31 <u> </u>	ches):						Hydric Soi	l Present? Yes No	<u>~</u>
Remarks:	· · · · · · · · · · ·						l		
^s c I - abbre	viation for silty clay le	bam							

AECOM	РНОТО	GRAPHIC LOG
Client Name:	Site Location:	Project No.
Arkansas Department of Transportation	Hwy.22 - Massard Creek – Barling, AR	040716
Date 10-16-18Data Point MC-05Photo No. 9Direction Photo Taken: DownDown		
Date 10-16-18 Data Point MC-05 Photo No. 10 Direction Photo Taken: North North Description: General landscape around the observation General landscape		
point.		

WETLAND DETERMINATION DATA FORM – Eastern Mountains and Piedmont Region

Project/Site: Hwy. 255, Massard Creek to Hwy. 22	City/County: Barling, Sebastian County	Sampling Date: 15 Oct. 2018
Applicant/Owner: Arkansas Department of Transportation	State: AR	Sampling Point: MC-06
Investigator(s): Jonathan Martinez	Section, Township, Range: <u>S5, T7N, R31W</u>	
Landform (hillslope, terrace, etc.): Terrace	ocal relief (concave, convex, none): <u>None</u>	Slope (%): <u>2</u>
Subregion (LRR or MLRA): LRR N, MLRA 118A Lat: 35° 19' 23.16	" N Long: <u>94° 19' 40.57" W</u>	Datum: WGS84
Soil Map Unit Name: Taft silt loam	NWI classifica	tion: Non-wet
Are climatic / hydrologic conditions on the site typical for this time of ye	ear? Yes 🗾 No (If no, explain in Re	marks.)
Are Vegetation, Soil, or Hydrology significantly	y disturbed? Are "Normal Circumstances" pr	esent? Yes 🔽 No
Are Vegetation, Soil, or Hydrology naturally pr	oblematic? (If needed, explain any answers	in Remarks.)
SUMMARY OF FINDINGS – Attach site map showing	g sampling point locations, transects,	important features, etc.

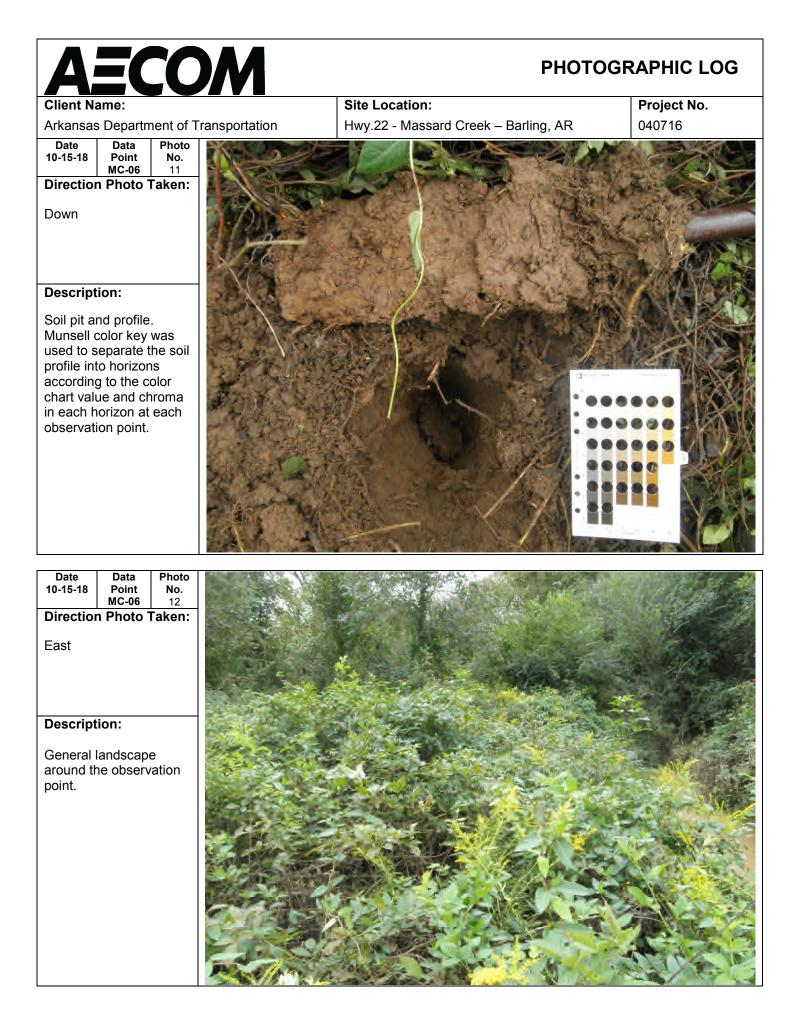
Hydrophytic Vegetation Present? Hydric Soil Present? Wetland Hydrology Present?	Yes Yes Yes	No No No	Is the Sampled Area within a Wetland?	Yes	No
Remarks: The area had received approximately 1	inch of rain ove	er prior three days.			

HYDROLOGY

Wetland Hydrology Indicators:	Secondary Indicators (minimum of two required)
Primary Indicators (minimum of one is required; check all that apply)	Surface Soil Cracks (B6)
Surface Water (A1) True Aquatic Plants (B14)	Sparsely Vegetated Concave Surface (B8)
High Water Table (A2) Hydrogen Sulfide Odor (C1)	Drainage Patterns (B10)
Saturation (A3) Oxidized Rhizospheres on Living Roots (C3)	Moss Trim Lines (B16)
Water Marks (B1) Presence of Reduced Iron (C4)	Dry-Season Water Table (C2)
Sediment Deposits (B2) Recent Iron Reduction in Tilled Soils (C6)	Crayfish Burrows (C8)
Drift Deposits (B3) Thin Muck Surface (C7)	Saturation Visible on Aerial Imagery (C9)
Algal Mat or Crust (B4) Other (Explain in Remarks)	Stunted or Stressed Plants (D1)
Iron Deposits (B5)	Geomorphic Position (D2)
Inundation Visible on Aerial Imagery (B7)	Shallow Aquitard (D3)
Water-Stained Leaves (B9)	Microtopographic Relief (D4)
Aquatic Fauna (B13)	FAC-Neutral Test (D5)
Field Observations:	
Surface Water Present? Yes No 🖌 Depth (inches):0	
Water Table Present? Yes No 🖌 Depth (inches): >16	
Saturation Present? Yes No V Depth (inches): >16 Wetland (includes capillary fringe)	Hydrology Present? Yes No
Describe Recorded Data (stream gauge, monitoring well, aerial photos, previous inspections), if available	ailable:
Remarks: Adjacent to a perennial stream (Stream 1) with moderate flow to the south. Stream 1 has rock, gradeeper pools. The OHWM approximately 1 foot from stream bottom. Soil pit was dug approximate approximately 2 feet at this location.	

, , ,	Absolute	Dominant	Indicator	Dominance Test worksheet:
Tree Stratum (Plot size: 30 feet)		Species?		
1. Ulmus americana	5	Yes	FACW	Number of Dominant Species That Are OBL EACW or EAC: 4 (A)
		·		That Are OBL, FACW, or FAC: (A)
2. Diospyros virginiana	10	Yes	FAC	Total Number of Dominant
3. Gleditsia tricanthos	10	Yes	FAC	Species Across All Strata: 6 (B)
4				
5				Percent of Dominant Species
		· <u> </u>		That Are OBL, FACW, or FAC:66.67% (A/B)
6		·		Prevalence Index worksheet:
7				
	25	= Total Cove	er	Total % Cover of: Multiply by:
50% of total cover: 12.5	20% of	total cover:	5	
Sapling/Shrub Stratum (Plot size: 15 feet)				FACW species x 2 =0
1. Fraxinus pennsylvanica	5	Yes	FACW	FAC species x 3 =
· ·		·		FACU species $0 x 4 = 0$
2. Ligustrum sinense	10	Yes	FACU	
3				UPL species $x_5 = \frac{1}{2}$
4				Column Totals: (A) (B)
5		·		Prevalence Index = B/A =0
6		·		Hydrophytic Vegetation Indicators:
7				1 - Rapid Test for Hydrophytic Vegetation
8				
9				✓ 2 - Dominance Test is >50%
- J	15			3 - Prevalence Index is ≤3.0 ¹
75		= Total Cove		4 - Morphological Adaptations ¹ (Provide supporting
50% of total cover: 7.5	20% of	total cover:	3	data in Remarks or on a separate sheet)
Herb Stratum (Plot size: 5 feet)				
1. Rubus argutus	80	Yes	FACU	Problematic Hydrophytic Vegetation ¹ (Explain)
2. Lonicera japonica	20	No	FACU	
3. Nekemias arborea	10	No	FACW	¹ Indicators of hydric soil and wetland hydrology must
4. Solidago canadensis	10	No	FACU	be present, unless disturbed or problematic.
4			1400	Definitions of Four Vegetation Strata:
5				
6				Tree – Woody plants, excluding vines, 3 in. (7.6 cm) or more in diameter at breast height (DBH), regardless of
7				height.
				lioigita
8		·		Sapling/Shrub – Woody plants, excluding vines, less
9		·		than 3 in. DBH and greater than or equal to 3.28 ft (1
10				m) tall.
11				Herb – All herbaceous (non-woody) plants, regardless
	120	= Total Cove	ər	of size, and woody plants less than 3.28 ft tall.
50% of total cover: 60		total cover:		
Woody Vine Stratum (Plot size: 30 feet)				Woody vine – All woody vines greater than 3.28 ft in
(i lot 0.201)				height.
1		·		
2				
3				
4				
		·		Hydrophytic
5		·		Vegetation Present? Yes V No
		= Total Cove		Present? Yes V No
50% of total cover: 0	20% of	total cover:	0	
Remarks: (Include photo numbers here or on a separate s	heet.)			

	· · · · · · · · · · · · · · · · · · ·		in needed to docui	nent the i	ndicator o	or confirm	the absend		13.)	
Depth	Matrix		Redo	x Features						
<u>(inches)</u>	Color (moist)		Color (moist)	%	<u>Type'</u>	Loc ²	Texture		Remarks	
0-3	10YR 4/3	100					scl*			
3-16	10YR 5/3	80	7.5YR 4/6	20			scl*			
		·								
——		·								
		·								
		·								
¹ Type: C=C	oncentration, D=Dep	letion, RM=	Reduced Matrix, MS	S=Masked	Sand Gra	ins.	² Location:	PL=Pore Lini	na, M=Matrix.	
Hydric Soil			,						oblematic Hy	dric Soils ³ :
Histosol			Dark Surface	(S7)					410) (MLRA 1	
	pipedon (A2)		Polyvalue Be		ce (S8) (M	LRA 147,		Coast Prairie		,
	istic (A3)		Thin Dark Su					(MLRA 14		
Hydroge	en Sulfide (A4)		Loamy Gleye	ed Matrix (F2)			Piedmont Flo	odplain Soils	(F19)
	d Layers (A5)		Depleted Ma					(MLRA 13		
	uck (A10) (LRR N)		Redox Dark						Dark Surface	
· ·	d Below Dark Surface	e (A11)	Depleted Dat				—	Other (Explai	in in Remarks))
	ark Surface (A12)		Redox Depre							
-	/lucky Mineral (S1) (L A 147, 148)	<u>-</u> KK N,	Iron-Mangan MLRA 13		35 (F 12) (I	<u>-</u> KK N,				
	Gleyed Matrix (S4)		Umbric Surfa		MI RA 13	6 122)	3	ndicators of hy	ydrophytic veg	etation and
						5, 122)			yaropriyae vog	
					oils (F19)	(MLRA 14	8)		loav must be r	resent
Sandy F	Redox (S5)		Piedmont Flo	odplain S				wetland hydro	logy must be p ed or problem	
Sandy F				odplain S				wetland hydro	logy must be p ed or problem	
Sandy F Stripped Restrictive	Redox (S5) I Matrix (S6)		Piedmont Flo Red Parent N	odplain S				wetland hydro		
Sandy F Stripped Restrictive Type:	Redox (S5) I Matrix (S6) Layer (if observed):		Piedmont Flo Red Parent N	odplain S			7) (wetland hydro	ed or problem	atic.
Sandy F Stripped Restrictive Type: Depth (in Remarks:	Redox (S5) I Matrix (S6) Layer (if observed): ches):		Piedmont Flo Red Parent N	odplain S			7) (wetland hydro unless disturb	ed or problem	atic.
Sandy F Stripped Restrictive Type: Depth (in Remarks:	Redox (S5) I Matrix (S6) Layer (if observed):		Piedmont Flo Red Parent N	odplain S			7) (wetland hydro unless disturb	ed or problem	atic.
Sandy F Stripped Restrictive Type: Depth (in Remarks:	Redox (S5) I Matrix (S6) Layer (if observed): ches):		Piedmont Flo Red Parent N	odplain S			7) (wetland hydro unless disturb	ed or problem	atic.
Sandy F Stripped Restrictive Type: Depth (in Remarks:	Redox (S5) I Matrix (S6) Layer (if observed): ches):		Piedmont Flo Red Parent N	odplain S			7) (wetland hydro unless disturb	ed or problem	atic.
Sandy F Stripped Restrictive Type: Depth (in Remarks:	Redox (S5) I Matrix (S6) Layer (if observed): ches):		Piedmont Flo Red Parent N	odplain S			7) (wetland hydro unless disturb	ed or problem	atic.
Sandy F Stripped Restrictive Type: Depth (in Remarks:	Redox (S5) I Matrix (S6) Layer (if observed): ches):		Piedmont Flo Red Parent N	odplain S			7) (wetland hydro unless disturb	ed or problem	atic.
Sandy F Stripped Restrictive Type: Depth (in Remarks:	Redox (S5) I Matrix (S6) Layer (if observed): ches):		Piedmont Flo Red Parent N	odplain S			7) (wetland hydro unless disturb	ed or problem	atic.
Sandy F Stripped Restrictive Type: Depth (in Remarks:	Redox (S5) I Matrix (S6) Layer (if observed): ches):		Piedmont Flo Red Parent N	odplain S			7) (wetland hydro unless disturb	ed or problem	atic.
Sandy F Stripped Restrictive Type: Depth (in Remarks:	Redox (S5) I Matrix (S6) Layer (if observed): ches):		Piedmont Flo Red Parent N	odplain S			7) (wetland hydro unless disturb	ed or problem	atic.
Sandy F Stripped Restrictive Type: Depth (in Remarks:	Redox (S5) I Matrix (S6) Layer (if observed): ches):		Piedmont Flo Red Parent N	odplain S			7) (wetland hydro unless disturb	ed or problem	atic.
Sandy F Stripped Restrictive Type: Depth (in Remarks:	Redox (S5) I Matrix (S6) Layer (if observed): ches):		Piedmont Flo Red Parent N	odplain S			7) (wetland hydro unless disturb	ed or problem	atic.
Sandy F Stripped Restrictive Type: Depth (in Remarks:	Redox (S5) I Matrix (S6) Layer (if observed): ches):		Piedmont Flo Red Parent N	odplain S			7) (wetland hydro unless disturb	ed or problem	atic.
Sandy F Stripped Restrictive Type: Depth (in Remarks:	Redox (S5) I Matrix (S6) Layer (if observed): ches):		Piedmont Flo Red Parent N	odplain S			7) (wetland hydro unless disturb	ed or problem	atic.
Sandy F Stripped Restrictive Type: Depth (in Remarks:	Redox (S5) I Matrix (S6) Layer (if observed): ches):		Piedmont Flo Red Parent N	odplain S			7) (wetland hydro unless disturb	ed or problem	atic.
Sandy F Stripped Restrictive Type: Depth (in Remarks:	Redox (S5) I Matrix (S6) Layer (if observed): ches):		Piedmont Flo Red Parent N	odplain S			7) (wetland hydro unless disturb	ed or problem	atic.
Sandy F Stripped Restrictive Type: Depth (in Remarks:	Redox (S5) I Matrix (S6) Layer (if observed): ches):		Piedmont Flo Red Parent N	odplain S			7) (wetland hydro unless disturb	ed or problem	atic.
Sandy F Stripped Restrictive Type: Depth (in Remarks:	Redox (S5) I Matrix (S6) Layer (if observed): ches):		Piedmont Flo Red Parent N	odplain S			7) (wetland hydro unless disturb	ed or problem	atic.
Sandy F Stripped Restrictive Type: Depth (in Remarks:	Redox (S5) I Matrix (S6) Layer (if observed): ches):		Piedmont Flo Red Parent N	odplain S			7) (wetland hydro unless disturb	ed or problem	atic.
Sandy F Stripped Restrictive Type: Depth (in Remarks:	Redox (S5) I Matrix (S6) Layer (if observed): ches):		Piedmont Flo Red Parent N	odplain S			7) (wetland hydro unless disturb	ed or problem	atic.



WETLAND DETERMINATION DATA FORM – Eastern Mountains and Piedmont Region

Project/Site: Hwy. 255, Massard Creek to Hwy. 22	City/County: Barling, Sebast	ian County S	ampling Date:	16 Oct. 2018
Applicant/Owner: Arkansas Department of Transportation		State: AR	Sampling Point	MC-07
Investigator(s): Jonathan Martinez	Section, Township, Range:			
Landform (hillslope, terrace, etc.): Terrace	ocal relief (concave, convex, r		Slope	e (%): <u>2</u>
Subregion (LRR or MLRA): LRR N, MLRA 118A Lat: 35° 19' 23.05	5" N Long: <u>94</u>	° 19' 39.35" W	Datum:	WGS84
Soil Map Unit Name: Taft silt loam		NWI classificati	on: Non-wet	
Are climatic / hydrologic conditions on the site typical for this time of y	/ear? Yes 🖌 No	_ (If no, explain in Rem	narks.)	
Are Vegetation, Soil, or Hydrology significant	y disturbed? Are "Norm	nal Circumstances" pre	sent? Yes 🗾	No
Are Vegetation, Soil, or Hydrology naturally p	roblematic? (If needed	, explain any answers	in Remarks.)	
SUMMARY OF FINDINGS – Attach site map showin	g sampling point locat	ions, transects, i	mportant fea	atures, etc.

Hydrophytic Vegetation Present? Hydric Soil Present? Wetland Hydrology Present?	Yes Yes Yes	No No No	Is the Sampled Area within a Wetland?	Yes	No
Remarks: The area had received approximately	/ 1 inch of rain of	over prior three days.	•		

HYDROLOGY

Wetland Hydrology Indicators:	Secondary Indicators (minimum of two required)
Primary Indicators (minimum of one is required; check all that apply)	Surface Soil Cracks (B6)
Surface Water (A1) True Aquatic Plants (B14)	Sparsely Vegetated Concave Surface (B8)
High Water Table (A2) Hydrogen Sulfide Odor (C1)	Drainage Patterns (B10)
Saturation (A3) Oxidized Rhizospheres on Living F	Roots (C3) Moss Trim Lines (B16)
Water Marks (B1) Presence of Reduced Iron (C4)	Dry-Season Water Table (C2)
Sediment Deposits (B2) Recent Iron Reduction in Tilled So	bils (C6) Crayfish Burrows (C8)
Drift Deposits (B3) Thin Muck Surface (C7)	Saturation Visible on Aerial Imagery (C9)
Algal Mat or Crust (B4) Other (Explain in Remarks)	Stunted or Stressed Plants (D1)
Iron Deposits (B5)	Geomorphic Position (D2)
Inundation Visible on Aerial Imagery (B7)	Shallow Aquitard (D3)
Water-Stained Leaves (B9)	Microtopographic Relief (D4)
Aquatic Fauna (B13)	FAC-Neutral Test (D5)
Field Observations:	
Surface Water Present? Yes No 🖌 Depth (inches):0	
Water Table Present? Yes No 🖌 Depth (inches): >16	
Saturation Present? Yes No Ver Depth (inches): >16 (includes capillary fringe)	Wetland Hydrology Present? Yes No
Describe Recorded Data (stream gauge, monitoring well, aerial photos, previous inspect	tions), if available:
Remarks: Adjacent to a perennial stream (Stream 1) with moderate flow to the north. Stream 1 had deeper pools. The OHWM approximately 1 foot from stream bottom. Soil pit was dug a approximately 2 feet at this location.	

	Absolute	Dominant	Indicator	Dominance Test worksheet:
Tree Stratum (Plot size: 30 feet)		Species?	<u>Status</u>	
Acer saccharinum	20	Yes	FACW	Number of Dominant Species That Are OBL, FACW, or FAC: 1 (A)
2. Fraxinus pennsylvanica	5	No	FACW	
	5			Total Number of Dominant
3. Diospyros virginiana		No	FAC	Species Across All Strata: 2 (B)
4. Salix nigra	5	No	OBL	Percent of Dominant Species
5. Morus rubra	5	No	FACU	That Are OBL, FACW, or FAC: (A/B)
6.				
7				Prevalence Index worksheet:
/	40	Tatal Cau		Total % Cover of:Multiply by:
500/ statel sever 20		= Total Cov		OBL species5 x 1 =5
50% of total cover: 20	20% of	total cover:	8	FACW species $30 \times 2 = 60$
Sapling/Shrub Stratum (Plot size: 15 feet)	_			
1. Fraxinus pennsylvanica	5	No	FACW	FAC species $x_3 = $
2. Diospyros virginiana	5	No	FAC	FACU species <u>130</u> x 4 = <u>520</u>
3. Ligustrum sinense	20	No	FACU	UPL species x 5 = 0
				Column Totals: 185 (A) 645 (B)
4				
5				Prevalence Index = B/A =3.5
6				Hydrophytic Vegetation Indicators:
7				
				1 - Rapid Test for Hydrophytic Vegetation
8				2 - Dominance Test is >50%
9				3 - Prevalence Index is ≤3.0 ¹
		= Total Cov		4 - Morphological Adaptations ¹ (Provide supporting
50% of total cover: 15	20% of	total cover	6	
Herb Stratum (Plot size: 5 feet)				data in Remarks or on a separate sheet)
1. Rubus argutus	80	Yes	FACU	Problematic Hydrophytic Vegetation ¹ (Explain)
2 Sambucus nigra	10	No	FAC	
	20		FACU	¹ Indicators of hydric soil and wetland hydrology must
3. Lonicera japonica		No		be present, unless disturbed or problematic.
4. Phytolacca americana	5	No	FACU	Definitions of Four Vegetation Strata:
5				Deminions of Four Vegetation Strata.
				Tree – Woody plants, excluding vines, 3 in. (7.6 cm) or
6				more in diameter at breast height (DBH), regardless of
1				height.
8				Sapling/Shrub – Woody plants, excluding vines, less
9				than 3 in. DBH and greater than or equal to 3.28 ft (1
10.				m) tall.
11				
· · · ·	115			Herb – All herbaceous (non-woody) plants, regardless
50% of total cover: 57.5		= Total Cov		of size, and woody plants less than 3.28 ft tall.
	20% of	total cover:	23	Woody vine – All woody vines greater than 3.28 ft in
Woody Vine Stratum (Plot size: 30 feet)				height.
1				
2				
2				
3				
4				Hydrophytic
5				Vegetation
		= Total Cov	er	Present? Yes No 🖌
50% of total cover: 0	20% of	total cover:	0	
Remarks: (Include photo numbers here or on a separate s	heet)			
	1000.)			

Profile Desc	ription: (Describe	o the dep	th needed to docun	nent the i	ndicator	or confirm	the absence	e of indicators.)	
Depth	Matrix			x Feature					
(inches)	Color (moist)		Color (moist)	%	<u>Type¹</u>	_Loc ²	Texture	Remarks	
0-1	10YR 3/2	100					silt loam	·	
1-9	10YR 4/3	100					scl*		
9-12	10YR 3/1	100					scl*	10% gravel/shale	
12-16	10YR 5/3	90	10YR 3/6	10			silty clay		
		<u> </u>							
1	·						2		
Hydric Soil I		etion, RM	=Reduced Matrix, MS	S=Masked	Sand Gra	ains.		PL=Pore Lining, M=Matrix. ators for Problematic Hydric Soils	s ³ .
Histosol			Dark Surface	(\$7)				2 cm Muck (A10) (MLRA 147)	5.
	vipedon (A2)		Polyvalue Be		ce (S8) (N	ILRA 147,		Coast Prairie Redox (A16)	
Black Hi	stic (A3)		Thin Dark Su					(MLRA 147, 148)	
	n Sulfide (A4)		Loamy Gleye		F2)		I	Piedmont Floodplain Soils (F19)	
	Layers (A5)		Depleted Mat				,	(MLRA 136, 147) Very Shallow Dark Surface (TF12)	
	ck (A10) (LRR N) I Below Dark Surface	e (A11)	Redox Dark S					Other (Explain in Remarks)	
·	irk Surface (A12)	, (, (,),	Redox Depre						
	lucky Mineral (S1) (L	.RR N,	Iron-Mangan			LRR N,			
	147, 148)		MLRA 13				2		
	leyed Matrix (S4)		Umbric Surfa					dicators of hydrophytic vegetation ar	nd
	edox (S5) Matrix (S6)		Piedmont Flo	•				etland hydrology must be present, nless disturbed or problematic.	
	ayer (if observed):					A 127, 147	, u	liess distarbed of problematic.	
	J								
31	ches):						Hydric Soi	l Present? Yes No	<u>~</u>
Remarks:	· · · · · · · · · · ·						l		
^s c I - abbre	viation for silty clay le	bam							

AECC	M	РНОТО	GRAPHIC LOG
Client Name:		Site Location:	Project No.
Arkansas Department of	Fransportation	Hwy.22 - Massard Creek – Barling, AR	040716
Date Data Photo 10-16-18 Point No. MC-07 13		The second	
Direction Photo Taken:			
Down			
Description:			
Soil pit and profile. Munsell color key was used to separate the soil profile into horizons according to the color chart value and chroma in each horizon at each observation point.			



WETLAND DETERMINATION DATA FORM – Eastern Mountains and Piedmont Region

Project/Site: Hwy. 255, Massard Creek to Hwy. 22	City/County: Barling, Sebas	tian County Si	ampling Date: 15 Oct. 2018
Applicant/Owner: Arkansas Department of Transportation			Sampling Point: MC-08
Investigator(s): Jonathan Martinez	_ Section, Township, Range:		
	ocal relief (concave, convex,		Slope (%): <u>2</u>
Subregion (LRR or MLRA): LRR N, MLRA 118A Lat: 35° 19' 23.20)" N Long: <u>9</u>	4° 19' 38.49" W	Datum: WGS84
Soil Map Unit Name: Taft silt loam		NWI classificati	on: Non-wet
Are climatic / hydrologic conditions on the site typical for this time of y	/ear? Yes 🖌 No	(If no, explain in Rem	narks.)
Are Vegetation, Soil, or Hydrology significant	y disturbed? Are "Nor	mal Circumstances" pres	sent? Yes 🖌 No
Are Vegetation, Soil, or Hydrology naturally p	roblematic? (If neede	d, explain any answers i	in Remarks.)
SUMMARY OF FINDINGS – Attach site map showin	g sampling point loca	tions, transects, i	mportant features, etc.

Hydrophytic Vegetation Present? Hydric Soil Present? Wetland Hydrology Present?	Yes Yes Yes	No No No	ン ン ン	Is the Sampled Area within a Wetland?	Yes	No
Remarks: The area had received approximately 1	inch of rain ove	er prior th	iree days.			

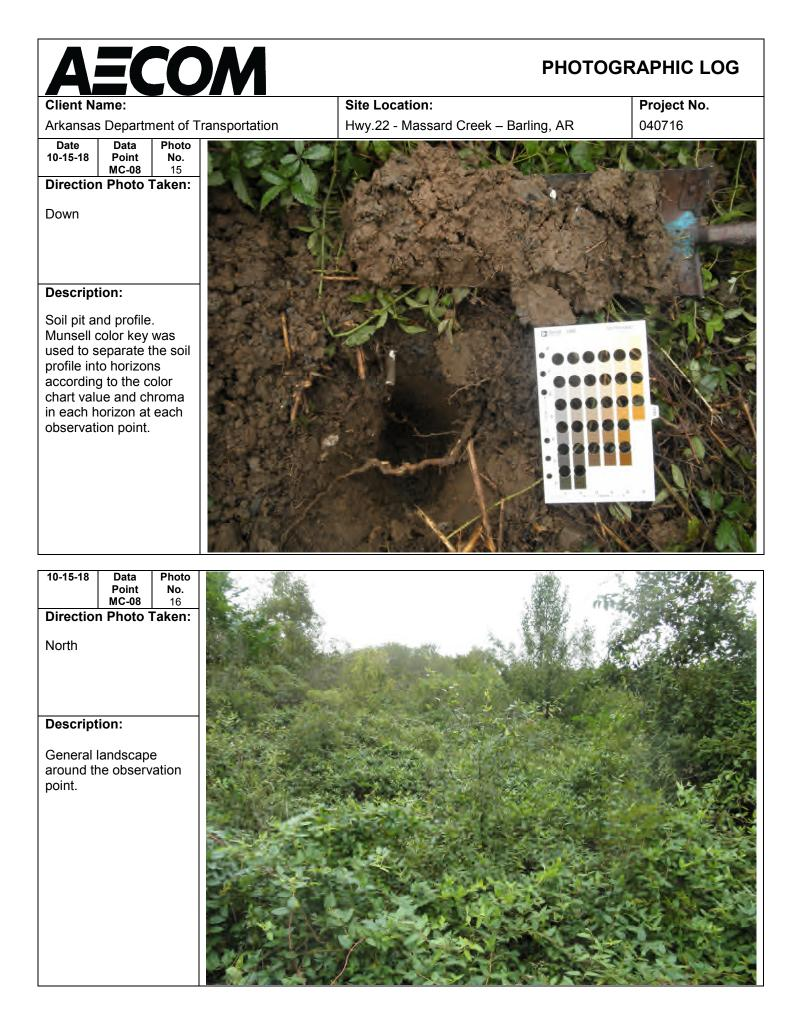
HYDROLOGY

L

Wetland Hydrology Indicators:	Secondary Indicators (minimum of two required)
Primary Indicators (minimum of one is required; check all that apply)	Surface Soil Cracks (B6)
Surface Water (A1) True Aquatic Plants (B14)	Sparsely Vegetated Concave Surface (B8)
High Water Table (A2) Hydrogen Sulfide Odor (C1)	Drainage Patterns (B10)
Saturation (A3) Oxidized Rhizospheres on Living	Roots (C3) Moss Trim Lines (B16)
Water Marks (B1) Presence of Reduced Iron (C4)	Dry-Season Water Table (C2)
Sediment Deposits (B2) Recent Iron Reduction in Tilled Sc	bils (C6) Crayfish Burrows (C8)
Drift Deposits (B3) Thin Muck Surface (C7)	Saturation Visible on Aerial Imagery (C9)
Algal Mat or Crust (B4) Other (Explain in Remarks)	Stunted or Stressed Plants (D1)
Iron Deposits (B5)	Geomorphic Position (D2)
Inundation Visible on Aerial Imagery (B7)	Shallow Aquitard (D3)
Water-Stained Leaves (B9)	Microtopographic Relief (D4)
Aquatic Fauna (B13)	FAC-Neutral Test (D5)
Field Observations:	
Surface Water Present? Yes No _ ✔ Depth (inches):0	
Water Table Present? Yes No 🖌 Depth (inches): >16	
Saturation Present? Yes <u>No</u> Depth (inches): <u>>16</u> (includes capillary fringe)	Wetland Hydrology Present? Yes No
Describe Recorded Data (stream gauge, monitoring well, aerial photos, previous inspect	tions), if available:
Remarks: Adjacent to a perennial stream (Stream 1) with moderate flow to the south. Stream 1 h and vegetation in between, average depth 5-10 inches. The OHWM approximately 1 fo from stream and the channel was incised approximately 3 feet at this location.	

	Absolute	Dominant I	ndicator	Dominance Test worksheet:
Tree Stratum (Plot size: 30 feet)	% Cover		Status	Number of Dominant Species
1. Salix nigra	5	Yes	OBL	That Are OBL, FACW, or FAC: (A)
2. Diospyros virginiana	5	Yes	FAC	
3 Celtis laevigata	10	Yes		Total Number of Dominant
	10	res	FACW	Species Across All Strata:6 (B)
4				Percent of Dominant Species
5				That Are OBL, FACW, or FAC: 50% (A/B)
6				
_				Prevalence Index worksheet:
7				Total % Cover of:Multiply by:
		= Total Cove		
50% of total cover: 10	20% of	total cover:	4	OBL species 35 x 1 = 70
Sapling/Shrub Stratum (Plot size: 15 feet)				TACW species $\underline{\qquad}$ $x \ge \underline{\qquad}$
1. Pyrus calleryana	5	No	* NI	FAC species5 x 3 =15
2. Ulmus americana	5	No	FACW	FACU species x 4 = 600
3. Ligustrum sinense	20	Yes	FACU	UPL species 0 x 5 = 0
	20	103	1700	405 000
4				Column Totals: (A) (B)
5				Prevalence Index = B/A =3.5
6				
				Hydrophytic Vegetation Indicators:
7				1 - Rapid Test for Hydrophytic Vegetation
8				2 - Dominance Test is >50%
9				3 - Prevalence Index is ≤3.0 ¹
	30	= Total Cove	er	
50% of total cover: 15	20% of	total cover:_	6	4 - Morphological Adaptations ¹ (Provide supporting
Herb Stratum (Plot size: 5 feet)		-		data in Remarks or on a separate sheet)
1. Lonicera japonica	70	Yes	FACU	Problematic Hydrophytic Vegetation ¹ (Explain)
	60	Yes	FACU	
2. Rubus argutus				¹ Indicators of hydric soil and wetland hydrology must
3. Nekemias arborea	20	No	FACW	be present, unless disturbed or problematic.
4				
5				Definitions of Four Vegetation Strata:
				Tree – Woody plants, excluding vines, 3 in. (7.6 cm) or
b				more in diameter at breast height (DBH), regardless of
7				height.
8		<u></u>		Conling/Chrub Woody plants evaluating vines loss
9.				Sapling/Shrub – Woody plants, excluding vines, less than 3 in. DBH and greater than or equal to 3.28 ft (1
10.				m) tall.
				,
11				Herb – All herbaceous (non-woody) plants, regardless
		= Total Cove		of size, and woody plants less than 3.28 ft tall.
50% of total cover:75	20% of	total cover:	30	Woody vine – All woody vines greater than 3.28 ft in
Woody Vine Stratum (Plot size: 30 feet)				height.
1				noight
2		· · · · · · · · · · · · · · · · · · ·		
3				
4				Hydrophytic
5				Vegetation
		= Total Cove		Present? Yes No V
50% of total cover: 0		total cover:		
Remarks: (Include photo numbers here or on a separate s *NI - not identified with wetland indicator status by USDA N				
The not identified with wetland indicator status by USDAN	N00			

Profile Desc	cription: (Describe	to the depth n	eeded to docur	nent the ir	ndicator	or confirm	the absence	e of indicato	ors.)	
Depth (inchoo)	Matrix			x Features		1.2.2	Tautuma		Demorte	
<u>(inches)</u> 0-1	Color (moist) 10YR 3/2	<u>%</u> (Color (moist)	%	<u>Type¹</u>	_Loc ²	<u> </u>		Remarks	
		·				·				
1-16	10YR 5/4	100					silty clay	20% grave	el/shale	
		. <u> </u>								
								_		
		·								
		·								
		· <u> </u>				·				
	oncentration, D=Dep	letion, RM=Rec	luced Matrix, M	S=Masked	Sand Gra	ains.			ng, M=Matrix.	3
Hydric Soil				()					oblematic Hyc	
Histosol		_	Dark Surface Polyvalue Be						A10) (MLRA 14	7)
	pipedon (A2) istic (A3)	_	_ Polyvalue Be _ Thin Dark St				148)	(MLRA 14	Redox (A16)	
	en Sulfide (A4)	_	_ Loamy Gleye			,,			odplain Soils (I	F19)
Stratified	d Layers (A5)	_	_ Depleted Ma					(MLRA 13	6, 147)	
	uck (A10) (LRR N)		_ Redox Dark						Dark Surface	(TF12)
	d Below Dark Surface	e (A11)	_ Depleted Da				—	Other (Explai	in in Remarks)	
	ark Surface (A12) /lucky Mineral (S1) (L	BR N	Redox Depression Iron-Mangan							
	A 147, 148)		MLRA 13		55 (1 12) (LITTIN,				
	Gleyed Matrix (S4)	_	Umbric Surfa		MLRA 13	6, 122)	³ Ir	ndicators of hy	ydrophytic vege	etation and
	Redox (S5)	_	Piedmont Flo						logy must be pr	
	Matrix (S6)	_	_ Red Parent I	Material (F	21) (MLR	A 127, 147) ι	inless disturb	ed or problema	tic.
	Layer (if observed):									
JI									N	N. V
Depth (in	cnes):						Hydric Sc	on Present?	Yes	
Remarks: *s c I - abbre	eviation for silty clay l	oam								



WETLAND DETERMINATION DATA FORM – Eastern Mountains and Piedmont Region

Project/Site: Hwy. 255, Massard Creek to Hwy. 22	City/County: Barling	Sebastian County	Sampling Date:	15 Oct. 2018
Applicant/Owner: Arkansas Department of Transportation		State: AR	_ Sampling Point	<u>. MC-09</u>
Investigator(s): Jonathan Martinez	Section, Township,	Range: S5, T7N, R31W		
Landform (hillslope, terrace, etc.): Terrace	ocal relief (concave, c		Slope	e (%): <u>2</u>
Subregion (LRR or MLRA): LRR N, MLRA 118A Lat: 35° 19' 18.91	"N L	.ong: <u>94° 19' 07.99" W</u>	Datum	WGS84
Soil Map Unit Name: Mountainburg sandy loam		NWI classifica	ation: Non-wet	
Are climatic / hydrologic conditions on the site typical for this time of ye	ear? Yes 🔽 No	o (If no, explain in Re	emarks.)	
Are Vegetation, Soil, or Hydrology significantly	y disturbed? Ar	e "Normal Circumstances" p	resent? Yes 💆	No
Are Vegetation, Soil, or Hydrology naturally pr	roblematic? (If	needed, explain any answer	s in Remarks.)	
SUMMARY OF FINDINGS – Attach site map showing	g sampling poin	t locations, transects,	important fea	atures, etc.

Hydrophytic Vegetation Present? Hydric Soil Present? Wetland Hydrology Present?	Yes Yes Yes	No No No	Is the Sampled Area within a Wetland?	Yes	No
Remarks: The area had received approximately	1 inch of rain ov	er prior three days.	•		

HYDROLOGY

Wetland Hydrology Indicators:	Secondary Indicators (minimum of two required)
Primary Indicators (minimum of one is required; check all that apply)	Surface Soil Cracks (B6)
Surface Water (A1) True Aquatic Plants (B14) High Water Table (A2) Hydrogen Sulfide Odor (C1) Saturation (A3) Oxidized Rhizospheres on Living Roots (C3) Water Marks (B1) Presence of Reduced Iron (C4) Sediment Deposits (B2) Recent Iron Reduction in Tilled Soils (C6) Drift Deposits (B3) Thin Muck Surface (C7) Algal Mat or Crust (B4) Other (Explain in Remarks) Iron Deposits (B5) Inundation Visible on Aerial Imagery (B7) Water-Stained Leaves (B9) Aquatic Fauna (B13)	 Sparsely Vegetated Concave Surface (B8) Drainage Patterns (B10) Moss Trim Lines (B16) Dry-Season Water Table (C2) Crayfish Burrows (C8) Saturation Visible on Aerial Imagery (C9) Stunted or Stressed Plants (D1) Geomorphic Position (D2) Shallow Aquitard (D3) Microtopographic Relief (D4) FAC-Neutral Test (D5)
Field Observations:	
Surface Water Present? Yes <u>No</u> Depth (inches): 0	
Water Table Present? Yes No 🖌 Depth (inches): >16	
Saturation Present? Yes No V Depth (inches): >16 Wetland	Hydrology Present? Yes No
Describe Recorded Data (stream gauge, monitoring well, aerial photos, previous inspections), if a	vailable:
Remarks: Adjacent to an ephemeral stream (Stream 4) with low flow to the east. Stream 4 has gravel and o OHWM approximately 6 inches from stream bottom. Soil pit was dug approximately 3 feet from s inches at this location.	

		•		
Tree Stratum (Plot size: <u>30 feet</u>)	Absolute	Dominant		Dominance Test worksheet:
1. Pinus taeda	<u>30</u>	<u>Species?</u> Yes	FAC	Number of Dominant Species That Are OBL EACW or EAC: 3 (A)
				That Are OBL, FACW, or FAC: (A)
2. Ulmus americana	5	No	FACW	Total Number of Dominant
3. Celtis laevigata	5	No	FACW	Species Across All Strata: 5 (B)
4. Cercis canadensis	5	No	FACU	
				Percent of Dominant Species
5				That Are OBL, FACW, or FAC: (A/B)
6				Prevalence Index worksheet:
7				
	45	= Total Cov	er	Total % Cover of: Multiply by:
50% of total cover:22.5		total cover:		OBL species x 1 =0
				FACW species $0 x 2 = 0$
Sapling/Shrub Stratum (Plot size: 15 feet) 1. Quercus rubra	5	No	FACU	FAC species x 3 =0
				0
2. Diospyros virginiana	5	No	FAC	FACU species $x = 0$
3. Ligustrum sinense	40	Yes	FACU	UPL species $0 x 5 = 0$
4				Column Totals: (A) (B)
4				
5				Prevalence Index = B/A =0
6				Hydrophytic Vegetation Indicators:
7				
				1 - Rapid Test for Hydrophytic Vegetation
8				✓ 2 - Dominance Test is >50%
9				$_$ 3 - Prevalence Index is $\leq 3.0^1$
		= Total Cov	er	4 - Morphological Adaptations ¹ (Provide supporting
50% of total cover: 25	20% of	total cover:	10	
Herb Stratum (Plot size: 5 feet)				data in Remarks or on a separate sheet)
1. Ligustrum sinense	30	Yes	FACU	Problematic Hydrophytic Vegetation ¹ (Explain)
	10			
2. Campsis radicans		No	FAC	¹ Indicators of hydric soil and wetland hydrology must
3. Toxicodendron radicans	10	No	FAC	be present, unless disturbed or problematic.
4 Parthenocissus quinquefolia	5	No	FACU	
··				Definitions of Four Vegetation Strata:
5				Tree – Woody plants, excluding vines, 3 in. (7.6 cm) or
6				more in diameter at breast height (DBH), regardless of
7				height.
8				
				Sapling/Shrub – Woody plants, excluding vines, less
9				than 3 in. DBH and greater than or equal to 3.28 ft (1
10				m) tall.
11				Herb – All herbaceous (non-woody) plants, regardless
	55	= Total Cov	er	of size, and woody plants less than 3.28 ft tall.
50% of total cover:27.5	20% of	total cover:	11	
Woody Vine Stratum (Plot size: 30 feet)				Woody vine – All woody vines greater than 3.28 ft in
	10	Vaa	EAC	height.
1. Toxicodendron radicans	10	Yes	FAC	
2. Campsis radicans	10	Yes	FAC	
3.				
A				
-				Hydrophytic
5				Vegetation
	20	= Total Cov	er	Present? Yes V No
50% of total cover: <u>10</u>	20% of	total cover:	4	
Remarks: (Include photo numbers here or on a separate s	heet.)			1

Profile Desc	ription: (Describe to	o the depth	needed to docur	nent the indic	cator or	confirm	the absence	e of indicators.)	
Depth	Matrix		Redo	x Features					
(inches)	Color (moist)	%	Color (moist)	<u>%</u> <u>T</u>	ype ¹	Loc ²	Texture	Remarks	
0-2	10YR 3/2	100					silt loam		
2-16	10YR 5/6	100					silt loam	30% gravel/shale	
								·	
								·	
			,					·	
								·	
	oncentration, D=Deple	etion, RM=R	educed Matrix, MS	S=Masked Sa	nd Grain	IS.		PL=Pore Lining, M=Matrix.	
Hydric Soil								ators for Problematic Hy	
Histosol			Dark Surface					2 cm Muck (A10) (MLRA 1	47)
	pipedon (A2)			low Surface (148) (Coast Prairie Redox (A16)	
Black Hi				ırface (S9) (M I	LRA 147	7, 148)		(MLRA 147, 148)	
	n Sulfide (A4)		Loamy Gleye				F	Piedmont Floodplain Soils	(F19)
	l Layers (A5)		Depleted Ma					(MLRA 136, 147)	
	ick (A10) (LRR N)		Redox Dark					Very Shallow Dark Surface	
	d Below Dark Surface	(A11)		rk Surface (F7	')			Other (Explain in Remarks))
Thick Da	ark Surface (A12)		Redox Depre						
	lucky Mineral (S1) (L l	RR N,		ese Masses (F	F12) (LF	RR N,			
	A 147, 148)		MLRA 13	•			2.		
	Sleyed Matrix (S4)			ice (F13) (MLI				dicators of hydrophytic veg	
	edox (S5)			odplain Soils				etland hydrology must be p	
	Matrix (S6) _ayer (if observed):		Red Parent M	Material (F21)	(IVILRA	127, 147) ur 1	nless disturbed or problem	auc.
	_ayer (ii observeu).								
Type:									
Depth (in	ches):		_				Hydric Soi	I Present? Yes	No
Remarks:									

		RAPHIC LOG
AECOM Client Name:	Site Location:	Project No.
Arkansas Department of Transportation	Hwy.22 - Massard Creek – Barling, AR	040716
Date 10-15-18Data Point MC-09Photo 		
Description: Soil pit and profile. Munsell color key was used to separate the soil profile into horizons according to the color chart value and chroma in each horizon at each observation point.		

Date Data Photo	
10-15-18 Point No. MC-09 18	
Direction Photo Taken:	
Direction Photo Taken.	
East	
Easi	AT ALL PROPERTY AND A MARK POLICIAL AND A MARK TO AND A MARK TO A MARK
Description:	
General landscape	
around the observation	
point.	
	A CARDEN AND A CARDEN A
	A REAL PROPERTY AND A REAL

Appendix E Public Involvement Synopsis and Tribal Consultation Letters

PUBLIC INVOLVEMENT SYNOPSIS

Job Number 040716 Massard Creek – Hwy. 22 (Widening & Reloc.)(Hwy. 255 & 253) Sebastian County Tuesday, August 28, 2018

An open forum Public Involvement meeting for the proposed safety improvements project was held at the Sacred Heart of Mary Catholic Church (Parish Hall) from 4:00 - 7:00 p.m. on Tuesday, August 28, 2018. A Public Officials Meeting was held at the same location at 3:00 p.m. Special efforts to involve minorities and the public in the meeting included the following:

- Display advertisement placed in the *Times Record* on Sunday, August 19, 2018 and Sunday, August 26, 2018.
- Public Service Announcement on Power 92.3 FM and Spanish Media Radio Stations.
- Outreach letters mailed to Public Officials.
- Distribution of flyers in the project area.

The following information was available for inspection and comment:

- Displays including an aerial photograph at a scale of 1-inch = 1000 feet.
- A large display of an aerial photograph at a scale of 1-inch = 100 feet.

Handouts for the public included a comment sheet and a small-scale map illustrating the project location, which was identical to the aerial photograph display. Copies of the handouts are attached.

Table 1 describes the results of the public participation at the meeting.

TABLE 1	
Public Participation	Totals
Attendance at meeting (including ARDOT staff and Crafton Tull staff)	110
Comments forms received	36

Crafton Tull staff reviewed all comments received and evaluated their contents. The summary of comments listed below reflects the personal perception or opinion of the person or organization making the statement. The sequencing of the comments is random and is not intended to reflect importance or numerical values. Some of the comments were combined and/or paraphrased to simplify the synopsis process.

TABLE 2			
Survey Results	Totals		
Supports the Highway 255 & 253Improvements	33		
Does not support Highway 255 & 253 Improvements	1		
No response to support/does not support	2		
Knowledge of historical, archeological or cemetery sites	1		
Knowledge of area environmental constraints	3		
Home or property offers limitations to the project	2		
Suggestions to better serve the needs of the community	15		
Beneficial impacts due to the proposed project	18		
Adverse impacts due to the proposed project	5		
No response to beneficial/adverse impacts	12		

An analysis of the responses received as a result of the public survey is shown in Table 2.

The following is a listing of comments concerning issues associated with this project:

- Four individuals wanted a noise study completed.
- Five individuals requested the curve at Sta. 171+58 to Sta. 177+64 be moved further right away from residences.
- Two individuals were concerned about the impact to the old sign/wall at Fort Chaffee.
- Two individuals stated the bike lanes were needed.
- Two individuals requested a left turn signal light at the intersection of Hwy. 255/Massard Road when headed west toward Fort Smith.
- Two individuals were concerned about the drop off for the overlay section of Hwy. 255 that will be turned over to the city.
- One individual requested a signal light at the intersection of Hwy. 255 and Red Oak Court.
- One individual requested a signal light at the intersection of Hwy. 255 and Chad Colley Blvd.
- Ben Geren Park is an environmental constraint.

Job Number 040716 Public Involvement Synopsis September 19, 2018 Page 3 of 3

- Three individuals commented it would affect their homes, businesses and rental properties.
- One individual stated they have a drainage issue at 605 Church Street in Barling.
- One individual requested a multi-use trail along Hwy. 255.

Attachments:

Public handouts, including blank comment form Small-scale display copies

ARKANSAS DEPARTMENT OF TRANSPORTATION (ARDOT) CITIZEN COMMENT FORM

ARDOT JOB NUMBER 040716 MASSARD CREEK - HWY. 22 (WIDENING & RELOC.) (HWYS. 255 & 253) SEBASTIAN COUNTY

LOCATION: SACRED HEART OF MARY CATHOLIC CHURCH (PARISH HALL) 1301 FRANK ST. BARLING, AR 72923 4:00 – 7:00 p.m. AUGUST 28, 2018

Make your comments on this form and leave it with ARDOT personnel at the meeting or mail it by 4:30 p.m. on Wednesday, September 12, 2018 to: Arkansas Department of Transportation, Environmental Division, P.O. Box 2261, Little Rock, AR, 72203-2261. Email: <u>environmentalpimeetings@ardot.gov</u>.

Yes	No	Do you feel there is a need for the proposed widening and relocation of Highway 255 and improvements to a section of Highway 253 in Sebastian County? Comment (optional)
		Do you know of any historical sites, family cemeteries, or archaeological sites in the project area? Please note and discuss with staff.
		Do you know of any environmental constraints, such as endangered species, hazardous waste sites, existing or former landfills, or parks and public lands in the vicinity of the project? Please note and discuss with ARDOT staff.
		Does your home or property offer any limitations to the project, such as septic systems, that the Department needs to consider in its design?

(Continue on Back)

Yes	No	
		Do you have a suggestion that would make this proposed project better serve the needs of the community?
		Do you feel that the proposed project will have any impacts (Beneficial or Adverse) on your property and/or community (economic, environmental, social, etc.)? Please explain.
you are	e a pro	essary for the ARDOT to contact property owners along potential routes. If operty owner along or adjacent to the route under consideration, please nation below. Thank you.
Name:		(Please Print)
		(<i>Please Print</i>) Phone: ()
Addres	S:	
Addres	S:	Phone: ()

For additional information, please visit our website at www.ardot.gov.

DEPARTAMENTO DE TRANSPORTE DE ARKANSAS (ARDOT) FORMULARIO DE COMENTARIOS DE CIUDADANOS

NUMERO DE TRABAJO DE ARDOT 040716 MASSARD CREEK- CARRETERA 22 (AMPLIACIÓN Y REUBICACIÓN) (CARRETERAS 255 & 253) **CONDADO DE SEBASTIAN**

LUGAR: IGLESIA CATÓLICA SAGRADO CORAZÓN DE MARIA (SALA PARROQUIAL) BARLING, AR 72923 4:00 A 7:00 P.M. MARTES 28 DE AGOSTO DEL 2018

Haga sus comentarios en este formulario y entréguelo al personal de ARDOT presente en la reunión o envíelo por correo antes de las 4:30 p.m. del miércoles 12 de septiembre del 2018 a: Arkansas Department of Transportation, Environmental Division, P.O. Box 2261, Little Rock, AR, 72203-2261. Correo electrónico: environmentalpimeetings@ardot.gov.

Sí	No	
		¿Siente usted que existe la necesidad de la propuesta de ampliación y
		reubicación de la Carretera 255 y las mejoras a una sección de la
		Carretera 253 en el Condado de Sebastian? Comente (opcional)

¿Sabe usted si existen sitios históricos, cementerios familiares, o sitios
arqueológicos en el área del proyecto? Por favor anote y discútalo con
los empleados de ARDOT

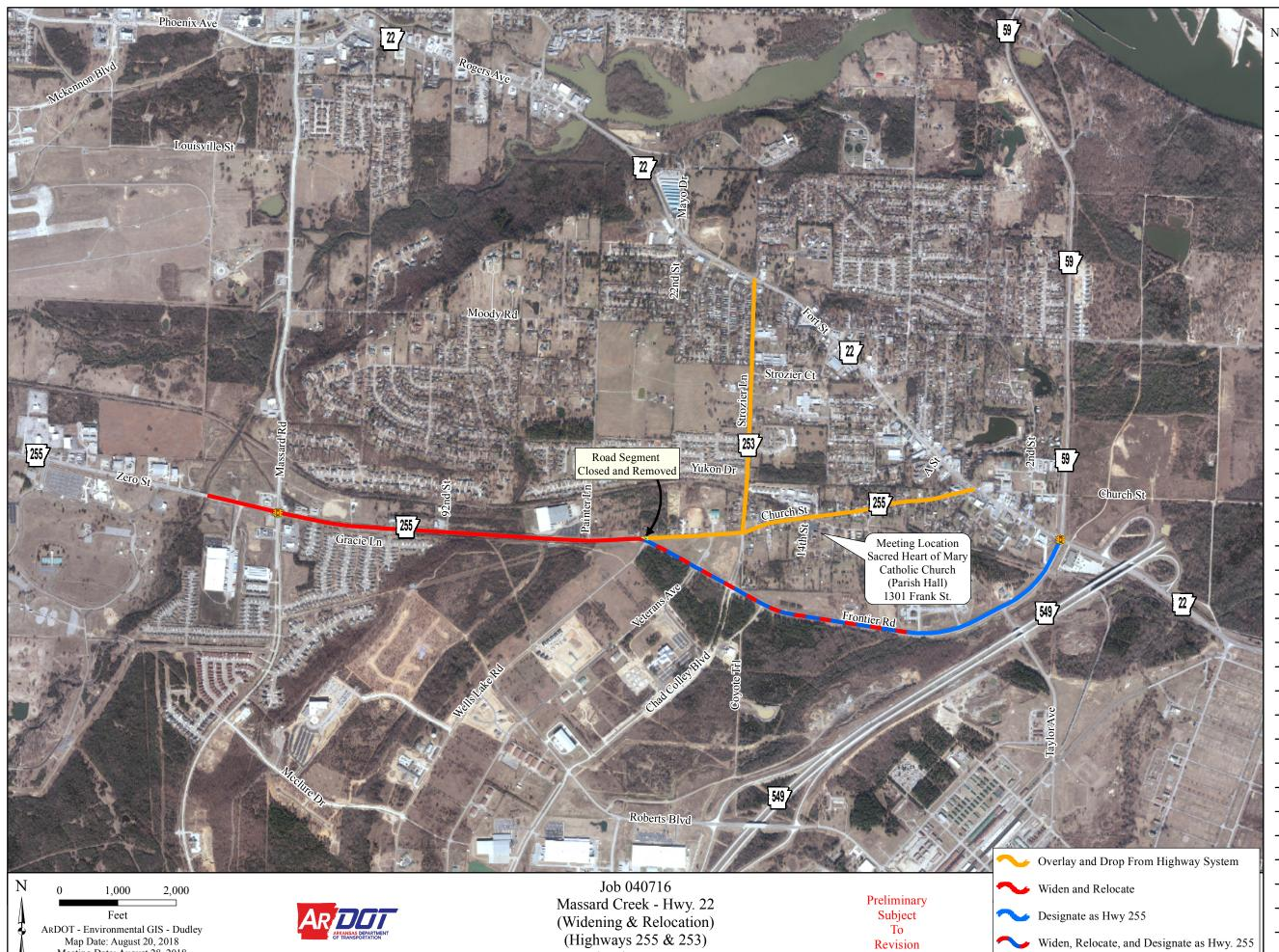
¿Sabe usted si existen restricciones ambientales, tales como especies en peligro de extinción, sitios de residuos peligrosos, vertederos de basura existentes o que se estén formado, o parques y terrenos públicos cercanos al proyecto? Por favor anote y discútalo con los empleados de ARDOT.

¿Su hogar o propiedad presenta alguna limitación al proyecto, tales como sistemas sépticos, los cuales el Departamento necesite considerar en su diseño?_____

Si	No	
		¿Tiene sugerencias que puedan ayudar a la propuesta de este proyecto para cubrir mejor las necesidades de la comunidad?
		¿Siente que la propuesta de este proyecto tendrá algún efecto (Beneficioso o Desfavorable) sobre su propiedad y/o comunidad (económico, ambiental, social, etc.)? Por favor explique:
sobre	las ruta	ecesario que ARDOT se comunique con los dueños de las propiedades as potenciales del proyecto. Si usted es dueño de propiedad a lo largo o ruta bajo consideración para el proyecto, favor de facilitar su información
		e abajo. Gracias.
Nombr	e:	(molde por favor)
Direcc	ión:	Tel.: ()
Correc	electro	
		ónico:
- (
Por fav	or escl	riba sus comentarios adicionales.
Por fav	/or esci	

Para mayor información, visite nuestra página web: www.ardot.gov.

También puede llamar a Edna Ramirez al 501 569 2904



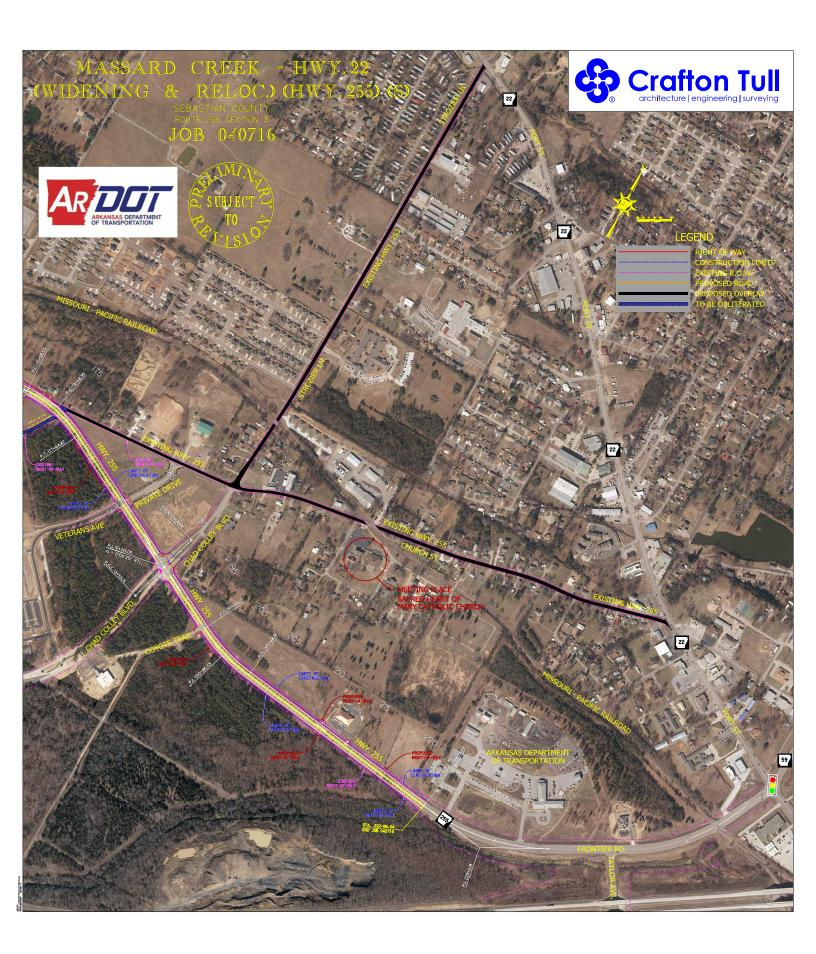
ARDOT - Environmental GIS - Dudley Map Date: August 20, 2018 Meeting Date: August 28, 2018 Public Involvement Handout

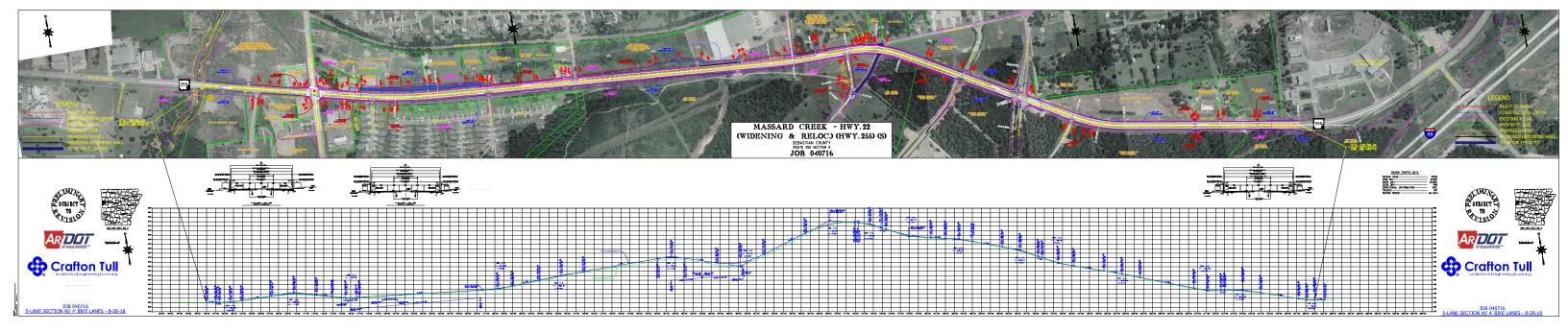


Massard Creek - Hwy. 22 (Widening & Relocation) (Highways 255 & 253) Sebastian County

	Notes:
-	
A CONTRACTOR	
Dami V	
E.C. Star	
Hard Barrier	
A. 1.	
<u> </u>	
5	
Con Canada	
and the second	
2	
1	
11-23	
A start	
1-1	
the second of the	
-th	
vay System	
e as Hwy. 255	

Photography: 2017 ADOP







Caddo Nation of Oklahoma

Post Office Box 487 • Binger, Oklahoma 73009• 405-656-2344 • Fax 405-656-2892

May 24, 2018

Company: FHV	VA Arkansas State Highway and Transportation Department
Description: A	rDOT Job No. 040716
County: Sabast	ian County
State: Arkansa	5
Point of Contact	: Randal Looney, Environmental Specialist, (501)324-6430, randal.looney@dot.gov

Dear Mr. Looney,

The Caddo Nation of Oklahoma Cultural Preservation Department received correspondence regarding the above project. Our office is committed to protecting sites important to the Caddo Nation's tribal heritage, culture, and religion. Furthermore, we are particularly concerned with archaeological sites that may contain human burials or remains, and any associated funerary objects.

Based on the description of the site in the correspondence from your office, and upon researching our database(s) and files, we find that the Caddo people occupied this area either historically or prehistorically. We are excited and ready to consult on this project. We ask that you keep the Caddo Nation updated on the progress of the Cultural Resources Survey. Please continue with the project as planned. However, should this project inadvertently uncover an archaeological site or object(s), we request that you halt all construction and ground disturbance activities and immediately contact the appropriate federal or state agencies, as well as our office.

We appreciate your initiating contact with the Caddo Nation of Oklahoma in order to obtain proper consultation. Should you have any questions, please contact me at 405-656-2344 ext. 2081.

Sincerely,

Derek Hill Cultural Preservation Department Caddo Nation of Oklahoma P.O. Box 487 Binger, OK 73009 dhill@caddonation.org



RECEIVED ARDOT

JUL 3 0 2018

Osage Nation Historic Preservation Office ENVIRONMENTAL

DIVISION

IVYYYX ROCU RUDON

Date: July 5, 2018

File: 1718-2783AR-5

RE: FHWA, ARDOT, Job Number 040716, Realign Section of Highway 255 and Highway 253, Sebastian County, Arkansas

Arkansas Highway & Transportation Department Randal Looney 700 West Capitol Ave, Suite 3130 Little Rock, AR 72201

Dear Mr. Looney,

The Osage Nation Historic Preservation Office has received notification and accompanying information for the proposed project FHWA, ARDOT, Job Number 040716, Realign Section of Highway 255 and Highway 253, Sebastian County, Arkansas. The proposed undertaking is located approximately 3.25 miles southwest of the Osage Trace. Expedient graves and temporary hunting camps may be located along this trail. I understand that the cultural resources survey is scheduled to be performed in the near future. This office looks forward to reviewing the final report.

In accordance with the National Historic Preservation Act, (NHPA) [16 U.S.C. 470 §§ 470-470w-6] 1966, undertakings subject to the review process are referred to in S101 (d) (6) (A), which clarifies that historic properties may have religious and cultural significance to Indian tribes. Additionally, Section 106 of NHPA requires Federal agencies to consider the effects of their actions on historic properties (36 CFR Part 800) as does the National Environmental Policy Act (43 U.S.C. 4321 and 4331-35 and 40 CFR 1501.7(a) of 1969).

The Osage Nation has a vital interest in protecting its historic and ancestral cultural resources, which are protected under the NHPA, NEPA, the Native American Graves Protection and Repatriation Act, and Osage law, and appreciates your consideration of the provided information in the planning process.

Should you have any questions or need any additional information, please feel free to contact me at the number listed below. Thank you for consulting with the Osage Nation on this matter.

Sincerely, James Munkres Archaeologist

RECEIVED

JUL 1 1 2018

FHWA ARKANSAS

QUAPAW TRIBE OF OKLAHOMA

P.O. Box 765 Quapaw, OK 74363-0765

(918) 542-1853 FAX (918) 542-4694

June 11, 2018

Arkansas State Highway and Transportation Department P.O. Box 2261 Little Rock, Arkansas 72203-2261

Re: Job No. 040716 Hwy. 22-Massard Creek (Widening & Reloc.) (Hwy. 255) (S) Sebastian County, Arkansas

To whom it may concern,

The Quapaw Tribe Historic Preservation Office has received and reviewed the information provided for the proposed Job No. 040716 Hwy. 22-Massard Creek (Widening & Reloc.) (Hwy. 255) (S) Sebastian County, Arkansas and concurs with your recommendations for this to conduct a cultural resources survey.

In accordance with the National Historic Preservation Act, (NHPA) [16 U.S C. 470 §§ 470-470w-6] 1966, undertakings subject to the review process are referred to in S101 (d) (6) (A), which clarifies that historic properties may have religious and cultural significance to Indian tribes. Additionally, Section 106 of NHPA requires Federal agencies to consider the effects of their actions on historic properties (36 CFR Part 800) as does the National Environmental Policy Act (43 U.S.C. 4321 and 4331-35 and 40 CFR 1501.7(a) of 1969).

The Quapaw Tribe has vital interests in protecting its historic and ancestral cultural resources. We do not anticipate that this project will adversely impact any cultural resources or human remains protected under the NHPA, NEPA, or the Native American Graves Protection and Repatriation Act. If however, artifacts or human remains are discovered during project construction, we ask that work cease immediately and that you contact the Quapaw Tribe Historic Preservation Office.

Should you have any questions or need any additional information, please feel free to contact me at the number listed below. Thank you for consulting with the Quapaw Tribe on this matter.

Sincerely,

Evenett Bandy

Tribal Historic Preservation Office Quapaw Tribe of Oklahoma P.O. Box 765 Quapaw, OK 74363 (w) 918-238-3100 JUN 1 4 2018 ENVIRONMENTAL DIVISION

RECEIVED

ARDOT



Arkansas Division

May 2, 2018

700 West Capitol Ave Suite 3130 Little Rock AR 72201 (501) 324-6430

In Reply Refer To: Job No. 040716 Hwy. 22-Massard Creek (Widening & Reloc.)(Hwy. 255)(S) Sebastian County HDA-AR

Mr. Everett Bandy Tribal Historic Preservation Officer The Quapaw Tribe of Oklahoma Post Office Box 765 Quapaw, Oklahoma 74056

Dear Mr. Bandy:

This letter is written in order to initiate consultation between the Federal Highway Administration, Arkansas Division Office and the Quapaw Tribe of Oklahoma regarding a federal-aid highway project that may potentially affect ancestral lands or properties that may be of religious or cultural significance to your Tribe.

The Arkansas Department of Transportation (ARDOT) plans to widen and realign a section of Highway 255 east of Painter Lane, and overlay two road segments in Fort Smith, Sebastian County (see project location map). The first overlay is along the abandoned portion of Highway 255, hereafter referred to as Church Street, and the second is Highway 253. More than half of the project area falls within a segment of the Trail of Tears route and buffer. To date, a survey of existing records regarding previously recorded archeological sites has been conducted and eight previously recorded sites, five of which are Native American, are documented in or near the area of potential effect (Table 1). The site forms for these nearby sites are attached. In an effort to identify any other archeological sites within the proposed project area, the ARDOT is planning to conduct a cultural resources survey of the project area.

Site Designation	Site Description/Type	NRHP Eligibility
3SB0082	Prehistoric Isolated Find	not eligible
3SB0083	Prehistoric Lithic Scatter & Historical Ceramic Scatter	unevaluated
3SB0741	Historical farmstead	unevaluated
3SB0745	Archaic-Woodland Prehistoric scatter & Historical Ceramic Scatter	unevaluated
3SB0746	Historical Structural Scatter	not eligible
3SB0763	Prehistoric Lithic Scatter	not eligible
3SB0765	Historical Ceramic & Glass Scatter	not eligible
3SB1056	WWII Structural Remains & Prehistoric Isolated Find	unevaluated

Table 1. Previously recorded archeological sites in/near project area.



Arkansas Division

May 2, 2018

700 West Capitol Ave Suite 3130 Little Rock AR 72201 (501) 324-6430

In Reply Refer To: Job No. 040716 Hwy. 22-Massard Creek (Widening & Reloc.)(Hwy. 255)(S) Sebastian County HDA-AR

Dr. Andrea Hunter Tribal Historic Preservation Officer The Osage Nation Post Office Box 779 Pawhuska, Oklahoma 74056

Dear Dr. Hunter:

This letter is written in order to initiate consultation between the Federal Highway Administration, Arkansas Division Office and the Osage Nation regarding a federal-aid highway project that may potentially affect ancestral lands or properties that may be of religious or cultural significance to your Nation.

The Arkansas Department of Transportation (ArDOT) plans to widen and realign a section of Highway 255 east of Painter Lane, and overlay two road segments in Fort Smith, Sebastian County (see project location map). The first overlay is along the abandoned portion of Highway 255, hereafter referred to as Church Street, and the second is Highway 253. More than half of the project area falls within a segment of the Trail of Tears route and buffer. To date, a survey of existing records regarding previously recorded archeological sites has been conducted and eight previously recorded sites, five of which are Native American, are documented in or near the area of potential effect (Table 1). The site forms for these nearby sites are attached. In an effort to identify any other archeological sites within the proposed project area, the ArDOT is planning to conduct a cultural resources survey of the project area.

Site Designation	Site Description/Type	NRHP Eligibility
3SB0082	Prehistoric Isolated Find	not eligible
3SB0083	Prehistoric Lithic Scatter & Historical Ceramic Scatter	unevaluated
3SB0741	Historical farmstead	unevaluated
3SB0745	Archaic-Woodland Prehistoric scatter & Historical Ceramic Scatter	unevaluated
3SB0746	Historical Structural Scatter	not eligible
3SB0763	Prehistoric Lithic Scatter	not eligible
3SB0765	Historical Ceramic & Glass Scatter	not eligible
3SB1056	WWII Structural Remains & Prehistoric Isolated Find	unevaluated

Table 1. Previously recorded archeological sites in/near project area.



Arkansas Division

May 2, 2018

700 West Capitol Ave Suite 3130 Little Rock AR 72201 (501) 324-6430

In Reply Refer To: Job No. 040716 Hwy. 22-Massard Creek (Widening & Reloc.)(Hwy. 255)(S) Sebastian County HDA-AR

Dr. Ian Thompson Tribal Historic Preservation Officer and NAGPRA Coordinator The Choctaw Nation of Oklahoma PO Box 1210 Durant, Oklahoma 74702

Dear Dr. Thompson:

This letter is written in order to initiate consultation between the Federal Highway Administration, Arkansas Division Office and the Choctaw Nation regarding a federal-aid highway project that may potentially affect ancestral lands or properties that may be of religious or cultural significance to your Nation.

The Arkansas Department of Transportation (ArDOT) plans to widen and realign a section of Highway 255 east of Painter Lane, and overlay two road segments in Fort Smith, Sebastian County (see project location map). The first overlay is along the abandoned portion of Highway 255, hereafter referred to as Church Street, and the second is Highway 253. More than half of the project area falls within a segment of the Trail of Tears route and buffer. To date, a survey of existing records regarding previously recorded archeological sites has been conducted and eight previously recorded sites, five of which are Native American, are documented in or near the area of potential effect (Table 1). The site forms for these nearby sites are attached. In an effort to identify any other archeological sites within the proposed project area, the ArDOT is planning to conduct a cultural resources survey of the project area.

Site Designation	Site Description/Type	NRHP Eligibility
3SB0082	Prehistoric Isolated Find	not eligible
3SB0083	Prehistoric Lithic Scatter & Historical Ceramic Scatter	unevaluated
3SB0741	Historical farmstead	unevaluated
3SB0745	Archaic-Woodland Prehistoric scatter & Historical Ceramic Scatter	unevaluated
3SB0746	Historical Structural Scatter	not eligible
3SB0763	Prehistoric Lithic Scatter	not eligible
3SB0765	Historical Ceramic & Glass Scatter	not eligible
3SB1056	WWII Structural Remains & Prehistoric Isolated Find	unevaluated

Table 1. Previously recorded archeological sites in/near project area.



Arkansas Division

May 2, 2018

700 West Capitol Ave Suite 3130 Little Rock AR 72201 (501) 324-6430

In Reply Refer To: Job No. 040716 Hwy. 22-Massard Creek (Widening & Reloc.)(Hwy. 255)(S) Sebastian County HDA-AR

Ms. Sheila Bird Historic Preservation Coordinator United Keetoowah Band of Cherokee Indians Post Office Box 1245 Tahlequah, Oklahoma 74465

Dear Ms. Bird:

This letter is written in order to initiate consultation between the Federal Highway Administration, Arkansas Division Office and the Keetoowah Band regarding a federal-aid highway project that may potentially affect ancestral lands or properties that may be of religious or cultural significance to your Band.

The Arkansas Department of Transportation (ArDOT) plans to widen and realign a section of Highway 255 east of Painter Lane, and overlay two road segments in Fort Smith, Sebastian County (see project location map). The first overlay is along the abandoned portion of Highway 255, hereafter referred to as Church Street, and the second is Highway 253. More than half of the project area falls within a segment of the Trail of Tears route and buffer. To date, a survey of existing records regarding previously recorded archeological sites has been conducted and eight previously recorded sites, five of which are Native American, are documented in or near the area of potential effect (Table 1). The site forms for these nearby sites are attached. In an effort to identify any other archeological sites within the proposed project area, the ArDOT is planning to conduct a cultural resources survey of the project area.

Site Designation	NRHP Eligibility				
3SB0082	Prehistoric Isolated Find	not eligible			
3SB0083	Prehistoric Lithic Scatter & Historical Ceramic Scatter	unevaluated			
3SB0741	Historical farmstead	unevaluated			
3SB0745	Archaic-Woodland Prehistoric scatter & Historical Ceramic Scatter	unevaluated			
3SB0746	Historical Structural Scatter	not eligible			
3SB0763	Prehistoric Lithic Scatter	not eligible			
3SB0765	Historical Ceramic & Glass Scatter	not eligible			
3SB1056	WWII Structural Remains & Prehistoric Isolated Find	unevaluated			

Table 1. Previously recorded archeological sites in/near project area.



Arkansas Division

May 2, 2018

700 West Capitol Ave Suite 3130 Little Rock AR 72201 (501) 324-6430

In Reply Refer To: Job No. 040716 Hwy. 22-Massard Creek (Widening & Reloc.)(Hwy. 255)(S) Sebastian County HDA-AR

Ms. Elizabeth Toombs Special Projects Officer Cherokee Nation of Oklahoma Post Office Box 948 Tahlequah, Oklahoma 74465

Dear Ms. Toombs:

This letter is written in order to initiate consultation between the Federal Highway Administration, Arkansas Division Office and the Cherokee Nation regarding a federal-aid highway project that may potentially affect ancestral lands or properties that may be of religious or cultural significance to your Nation.

The Arkansas Department of Transportation (ARDOT) plans to widen and realign a section of Highway 255 east of Painter Lane, and overlay two road segments in Fort Smith, Sebastian County (see project location map). The first overlay is along the abandoned portion of Highway 255, hereafter referred to as Church Street, and the second is Highway 253. More than half of the project area falls within a segment of the Trail of Tears route and buffer. To date, a survey of existing records regarding previously recorded archeological sites has been conducted and eight previously recorded sites, five of which are Native American, are documented in or near the area of potential effect (Table 1). The site forms for these nearby sites are attached. In an effort to identify any other archeological sites within the proposed project area, the ARDOT is planning to conduct a cultural resources survey of the project area.

Site Designation	Site Description/Type	NRHP Eligibility	
3SB0082	Prehistoric Isolated Find	not eligible	
3SB0083	Prehistoric Lithic Scatter & Historical Ceramic Scatter	unevaluated	
3SB0741	Historical farmstead	unevaluated	
3SB0745	Archaic-Woodland Prehistoric scatter & Historical Ceramic Scatter	unevaluated	
3SB0746	Historical Structural Scatter	not eligible	
3SB0763	Prehistoric Lithic Scatter	not eligible	
3SB0765	Historical Ceramic & Glass Scatter	not eligible	
3SB1056	WWII Structural Remains & Prehistoric Isolated Find	unevaluated	

Table 1. Previously recorded archeological sites in/near project area.



Arkansas Division

May 2, 2018

700 West Capitol Ave Suite 3130 Little Rock AR 72201 (501) 324-6430

In Reply Refer To: Job No. 040716 Hwy. 22-Massard Creek (Widening & Reloc.)(Hwy. 255)(S) Sebastian County HDA-AR

Mr. Phil Cross Acting Tribal Historic Preservation Officer Caddo Nation of Oklahoma Post Office Box 487 Binger, Oklahoma 73009

Dear Mr. Cross:

This letter is written in order to initiate consultation between the Federal Highway Administration, Arkansas Division Office and the Caddo Nation regarding a federal-aid highway project that may potentially affect ancestral lands or properties that may be of religious or cultural significance to your Nation.

The Arkansas Department of Transportation (ARDOT) plans to widen and realign a section of Highway 255 east of Painter Lane, and overlay two road segments in Fort Smith, Sebastian County (see project location map). The first overlay is along the abandoned portion of Highway 255, hereafter referred to as Church Street, and the second is Highway 253. More than half of the project area falls within a segment of the Trail of Tears route and buffer. To date, a survey of existing records regarding previously recorded archeological sites has been conducted and eight previously recorded sites, five of which are Native American, are documented in or near the area of potential effect (Table 1). The site forms for these nearby sites are attached. In an effort to identify any other archeological sites within the proposed project area, the ARDOT is planning to conduct a cultural resources survey of the project area.

Site Designation	Site Description/Type	NRHP Eligibility	
3SB0082	Prehistoric Isolated Find	not eligible	
3SB0083	Prehistoric Lithic Scatter & Historical Ceramic Scatter	unevaluated	
3SB0741	Historical farmstead	unevaluated	
3SB0745	Archaic-Woodland Prehistoric scatter & Historical Ceramic Scatter	unevaluated	
3SB0746	Historical Structural Scatter	not eligible	
3SB0763	Prehistoric Lithic Scatter	not eligible	
3SB0765	Historical Ceramic & Glass Scatter	not eligible	
3SB1056	WWII Structural Remains & Prehistoric Isolated Find	unevaluated	

Table 1. Previously recorded archeological sites in/near project area.

Please review this information and notify us of any constraints or concerns that you may have regarding this undertaking. We would greatly appreciate your input regarding not only this project but also sites or properties in the immediate area that might be of cultural or religious significance to your Nation. If you have any questions or need additional information, please contact me at (501) 324-6430.

Sincerely,

ml-

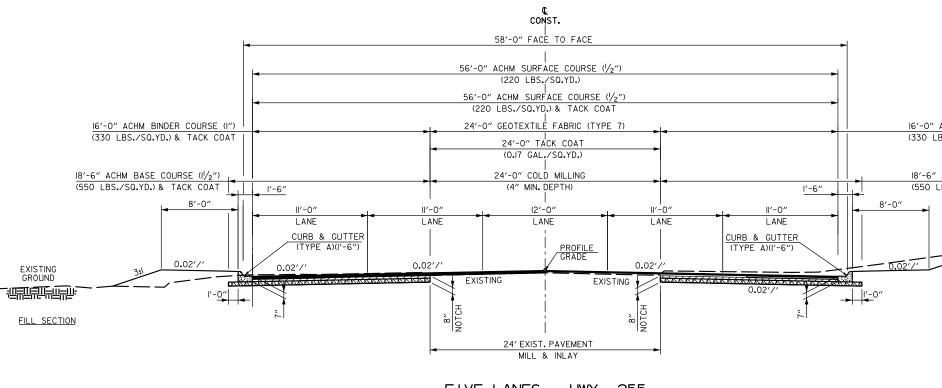
Randal Looney Environmental Coordinator

Enclosure

Appendix F Roadway Design Sheet and Typical Sections

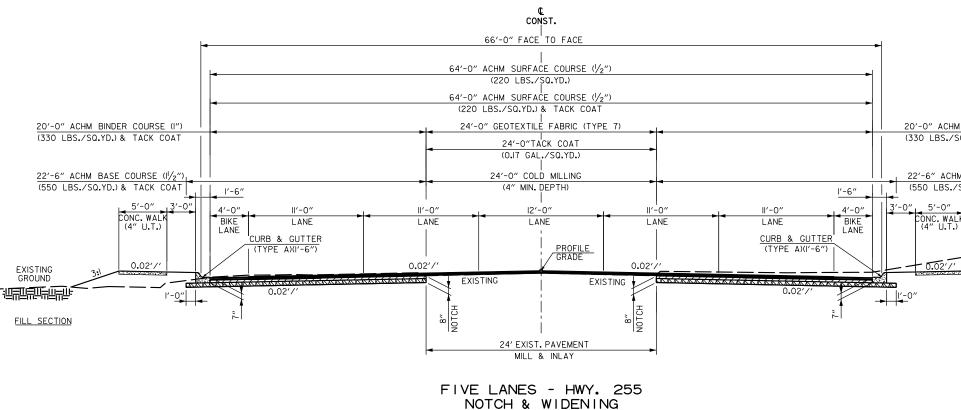
ROADWAY DESIGN REQUEST

Job Number 040716 FA	AP No. STP	F-0065(52)	C	ounty Sebastian	1
Job Name Massard Creek – Hwy. 22	e (Widening & R	eloc.) (Hwy. 255) (S)		
Design Engineer Crafton Tull		Environn	nental Staff	AECOM	
Brief Project Description <u>Widen</u>	Hwy. 255 from tv	wo lanes to five l	anes, relocatin	g a portion to Front	tier Rd.
A. Existing Conditions:					
Roadway Width: 24'		Shoulder 7	Гуре/Width	4'	
Number of Lanes and Width:	2-12'	Existing Ri	ght-of-Way:	100'	
Sidewalks? No	Location:	N/A	Width	N/A	
Bike Lanes? <u>No</u>	Location:	N/A	Width:	N/A	
B. Proposed Conditions:					
Roadway Width: 56'-64'		Shoulder	Type/Width	: <u>C&G</u>	
Number of Lanes and Width:	4-11', 1-12'	Proposed Ri	ight-of-Way	: 100'- 210'	
Sidewalks? Yes	Location:	Hwy. 255, Frontier Rd.	Width:	_5'	
Bike Lanes? <u>Yes</u>	Location:	Hwy. 255, Frontier Rd.	Width:	2-4'	
C. Construction Information: If detour: Where: <u>N/A</u>		Length:	N/A		_
D. Design Traffic Data: <u>2019</u> ADT: <u>9,300</u> Design Speed: <u>45</u>		39 ADT:	10,900	% Trucks:	6
E. Approximate total length of pr	roject: 2.33	mile(s	s)		
F. Justification for proposed impa	rovements:	Improve traffic f	low and safety	,	
G. Total Relocatees: 2	Residence			nesses: $\frac{2}{2}$. T.
H. Have you coordinated with an	y outside agen	icies (e.g., FH	WA, City, C	County, etc.)?	No
Agency/Official	Perso	on Contacted		Date	




FIVE LANES - HWY. 255 NOTCH & WIDENING

STA. 100+00.00 TO STA. 112+00.00



STA. II2+00.00 TO STA. II6+27.79

DATE REVISED	DATE FILMED	DATE REVISED	DATE FILMED	FED.RD. DIST.NO.	STATE	FED.AID PROJ.NO.	SHEET NO.	TOTAL SHEETS
				6	ARK.			
				JOB	NO.	040716	2	143
		T۱	PICAL S	SECTIONS OF IN	IPROVEN	IENT		



16'-O" ACHM BINDER COURSE (I") (330 LBS./SQ.YD.) & TACK COAT

18'-6" ACHM BASE COURSE ($I_{2}^{\prime\prime}$) (550 LBS./SQ.YD.) & TACK COAT

> EXISTING GROUND CUT SECTION

> > NOTES

THE FINAL 2" OF SURFACE COURSE IS TO BE PLACED AFTER ALL OTHER COURSES HAVE BEEN LAID. LONGITUDINAL JOINTS SHALL BE AT LANE LINES.

THE EXISTING ASPHALT PAVEMENT TO BE REMOVED FROM THE REMAINING PAVEMENT SHALL BE SEPARATED BY SAWING ALONG A NEAT LINE. AFTER SAWING, THE PAVEMENT TO BE REMOVED SHALL BE CAREFULLY REMOVED IN A MANNER THAT WILL NOT DAMAGE THE PAVEMENT THAT IS TO REMAIN. ANY DAMAGE OF THE ASPHALT PAVEMENT THAT IS TO REMAIN IN PLACE SHALL BE REPAIRED AT THE CONTRACTOR'S EXPENSE.

TRANSVERSE EXPANSION JOINTS SHALL BE PLACED IN CONCRETE WALKS AT 45' INTERVALS.

PRIOR TO AND DURING PLACEMENT OF PAVEMENT IN FRONT OF THE CURB AND GUTTER, THE CONTRACTOR SHALL MAINTAIN POSITIVE DRAINAGE AT ALL TIMES. THE METHOD(S) USED SHALL BE APPROVED BY THE ENGINEER, PAYMENT FOR THIS WORK SHALL BE CONSIDERED INCLUDED IN THE PRICE BID FOR THE VARIOUS CONTRACT ITEMS.

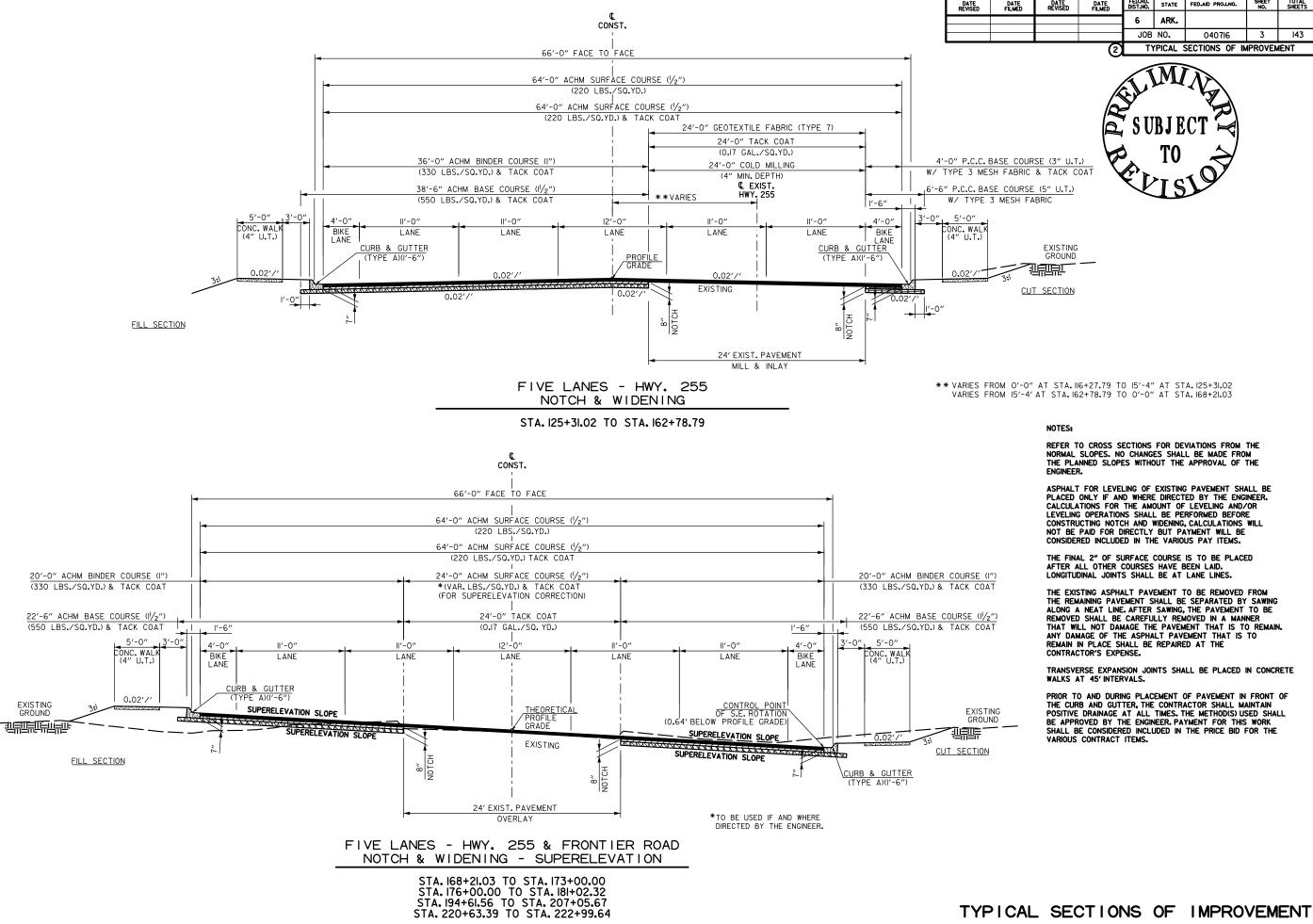
TYPICAL SECTIONS OF IMPROVEMENT

20'-0" ACHM BINDER COURSE (I") (330 LBS./SQ.YD.) & TACK COAT

22'-6" ACHM BASE COURSE (11/2") (550 LBS./SQ.YD.) & TACK COAT

> EXISTING GROUND CUT SECTION

G:\17103100_Hwy255\TRANSP\dgn\typical\r040716 TYP0I.dgn



DATE	DATE	DATE	DATE	FED.RD. DIST.NO.	STATE	FED.AID PROJ.NO.	SHEET	TOTAL SHEETS
DATE REVISED	DATE FILMED	DATE REVISED	DATE FILMED				NO.	SHEETS
				6	ARK.			
				JOB	N0.	040716	3	143
			2	T۱	PICAL S	SECTIONS OF IN	IPROVEN	IENT
				1	M			
					L	Λ		
				\$ ^m		Y		
				7 C II	BJE			
				30	DJC			
				3	ТΛ	5		
	BASE COUR: SH FABRIC		— \		10	$\overline{\mathbf{A}}$		
			JAI	Y D		19/		
	SE COURSE			X	72	V		
W/ ITPE	3 MESH FA	BRIC						
5'-0"								
CONC. WALK (4″ U.T.)								
		EXISTING						
0.02′/′	3:1							
	<u>CUT</u>	SECTION						

** VARIES FROM 0'-0" AT STA. 16+27.79 TO 15'-4" AT STA. 125+31.02 VARIES FROM 15'-4' AT STA. 162+78.79 TO 0'-0" AT STA. 168+21.03

NOTES:

REFER TO CROSS SECTIONS FOR DEVIATIONS FROM THE NORMAL SLOPES, NO CHANGES SHALL BE MADE FROM THE PLANNED SLOPES WITHOUT THE APPROVAL OF THE ENGINEER.

ASPHALT FOR LEVELING OF EXISTING PAVEMENT SHALL BE PLACED ONLY IF AND WHERE DIRECTED BY THE ENGINEER. CALCULATIONS FOR THE AMOUNT OF LEVELING AND/OR LEVELING OPERATIONS SHALL BE PERFORMED BEFORE CONSTRUCTING NOTCH AND WIDENING, CALCULATIONS WILL NOT BE PAID FOR DIRECTLY BUT PAYMENT WILL BE CONSIDERED INCLUDED IN THE VARIOUS PAY ITEMS.

THE FINAL 2" OF SURFACE COURSE IS TO BE PLACED AFTER ALL OTHER COURSES HAVE BEEN LAID. LONGITUDINAL JOINTS SHALL BE AT LANE LINES.

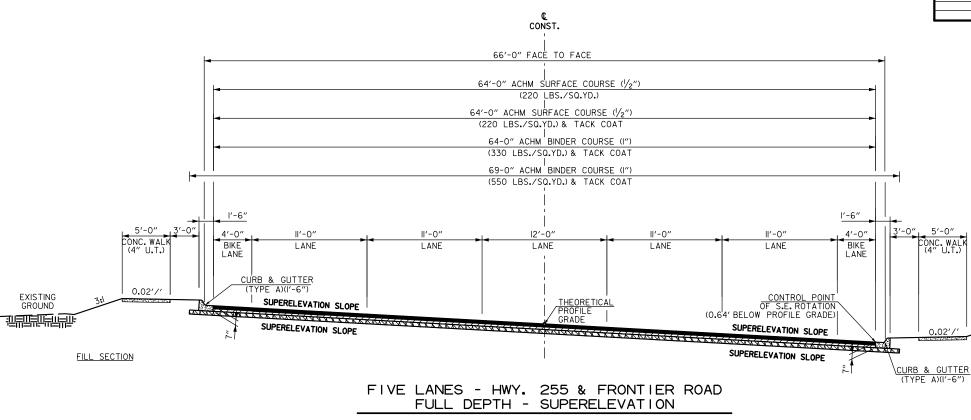
THE EXISTING ASPHALT PAVEMENT TO BE REMOVED FROM THE REMAINING PAVEMENT SHALL BE SEPARATED BY SAWING ALONG A NEAT LINE. AFTER SAWING, THE PAVEMENT TO BE REMOVED SHALL BE CAREFULLY REMOVED IN A MANNER THAT WILL NOT DAMAGE THE PAVEMENT THAT IS TO REMAIN. ANY DAMAGE OF THE ASPHALT PAVEMENT THAT IS TO REMAIN IN PLACE SHALL BE REPAIRED AT THE CONTRACTOR'S EXPENSE.

TRANSVERSE EXPANSION JOINTS SHALL BE PLACED IN CONCRETE WALKS AT 45' INTERVALS.

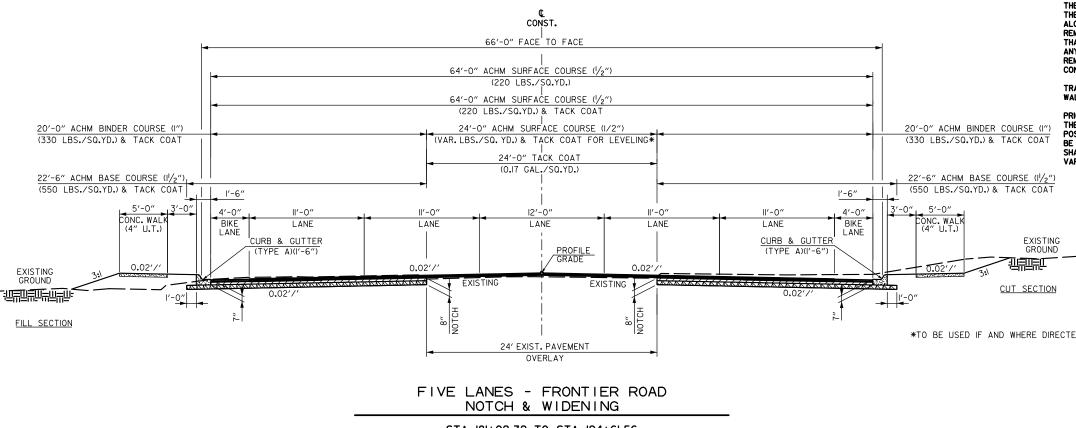
	THE CURB AND GUT POSITIVE DRAINAGE BE APPROVED BY TI SHALL BE CONSIDER VARIOUS CONTRACT
IT SECTION	

PRIOR TO AND DURING PLACEMENT OF PAVEMENT IN FRONT OF THE CURB AND GUTTER, THE CONTRACTOR SHALL MAINTAIN TAT ALL TIMES. THE METHOD(S) USED SHALL THE ENGINEER. PAYMENT FOR THIS WORK RED INCLUDED IN THE PRICE BID FOR THE ITEMS.

G:\17103100_Hwy255\TRANSP\dgn\typical\r040716 TYP0I.dgn




STA. 173+00.00 TO STA. 176+00.00



STA. 181+02.32 TO STA. 194+61.56 STA. 207+05.67 TO STA 220+63.39

DATE REVISED	DATE FILMED	DATE REVISED	DATE FILMED	FED.RD. DIST.NO.	STATE	FED.AID PROJ.NO.	SHEET NO.	TOTAL SHEETS
				6	ARK.			
				JOB	NO.	040716	4	143
			2	T۱	PICAL S	SECTIONS OF IN	IPROVEN	IENT



5'-0" CONC. WALL EXISTING GROUND 0.021 CUT SECTION

NOTES:

ASPHALT FOR LEVELING OF EXISTING PAVEMENT SHALL BE PLACED ONLY IF AND WHERE DIRECTED BY THE ENGINEER. CALCULATIONS FOR THE AMOUNT OF LEVELING AND/OR LEVELING OPERATIONS SHALL BE PERFORMED BEFORE CONSTRUCTING NOTCH AND WIDENING, CALCULATIONS WILL NOT BE PAID FOR DIRECTLY BUT PAYMENT WILL BE CONSIDERED INCLUDED IN THE VARIOUS PAY ITEMS.

THE FINAL 2" OF SURFACE COURSE IS TO BE PLACED AFTER ALL OTHER COURSES HAVE BEEN LAID. LONGITUDINAL JOINTS SHALL BE AT LANE LINES.

THE EXISTING ASPHALT PAVEMENT TO BE REMOVED FROM THE REMAINING PAVEMENT SHALL BE SEPARATED BY SAWING ALONG A NEAT LINE. AFTER SAWING, THE PAVEMENT TO BE REMOVED SHALL BE CAREFULLY REMOVED IN A MANNER THAT WILL NOT DAMAGE THE PAVEMENT THAT IS TO REMAIN. ANY DAMAGE OF THE ASPHALT PAVEMENT THAT IS TO REMAIN IN PLACE SHALL BE REPAIRED AT THE CONTRACTOR'S EXPENSE.

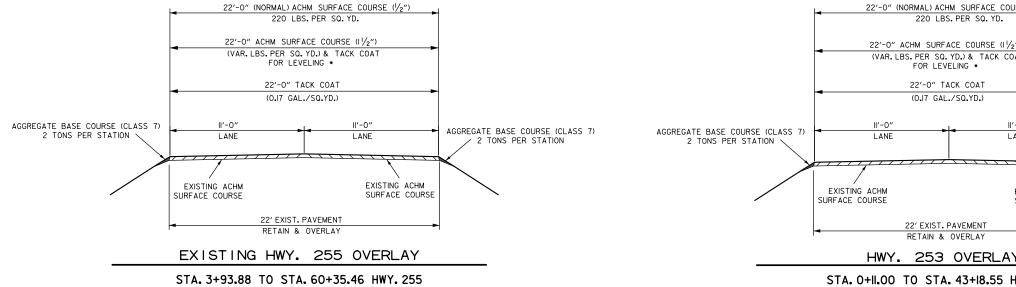
TRANSVERSE EXPANSION JOINTS SHALL BE PLACED IN CONCRETE WALKS AT 45' INTERVALS.

PRIOR TO AND DURING PLACEMENT OF PAVEMENT IN FRONT OF THE CURB AND GUITER, THE CONTRACTOR SHALL MAINTAIN POSITIVE DRAINAGE AT ALL TIMES, THE METHOD(S) USED SHALL BE APPROVED BY THE ENGINEER, PAYMENT FOR THIS WORK SHALL BE CONSIDERED INCLUDED IN THE PRICE BID FOR THE VARIOUS CONTRACT ITEMS.

*TO BE USED IF AND WHERE DIRECTED BY THE ENGINEER.



0/3/2018



	DATE REVISED	DATE FILMED	DATE REVISED	DATE FILMED	FED.RD. DIST.NO.	STATE	FED.AID PROJ.NO.	SHEET NO.	TOTAL SHEETS
					6 JOB	ARK. NO.	040716	5	143
•				2		PICAL S	SECTIONS OF I	MPROVEN	IENT
					J.	M	N		
				a	\$ 7 a 11	n t 11			
					50	BJE			
				F) // ~	10	$\overline{\mathbf{A}}$		
						IS	J.		
:01	IRSE (1∕2″)								
11/2									
CC	AT								
	-0" ANE	AGC	REGATE BAS			7)			
<u> </u>			2 TONS	PER STATI	ON				
			$\overline{}$						
	SURFACE C	UURSE							
~ `	<i>.</i>								
<u>` A</u> +	1WY. 253	5							
			NOTES:		25 25		5 500		
		F	THE CONTRA REMOVING AN PAVEMENT M NCLUDED IN	ID DISPOSIN ARKERS. PA	G OF AN YMENT W	Y EXISTI /ILL BE	ING RAISED		
		l	J.S. MAILBOX	ES WITHIN 1	THE PRO	JECT LIN	E FOR MAINTAIN IITS IN SUCH A	MANNER	
		(SHALL MAI	NTAIN AI	ND RELO	BE PROVIDED. TH CATE IF NECESS		
			HE AGGREGA						
		T C	HE MATERIA	L IN THE B STABLE ANI	ASE COU) FREE (RSE SHA DF SEGR	AL SECTION. ALL BE UNIFORM EGATED AREAS. OF THIS CONTRA		
		*1	O BE USED	IF AND WHE	ERE	TANT			
	TYF		_ SEC		NS	OF	IMPRO	VEM	
	I YF	' I CAL	_ SEC		NS		IMPRO	VEM	ENT



DEPARTMENT OF THE ARMY

LITTLE ROCK DISTRICT, CORPS OF ENGINEERS POST OFFICE BOX 867 LITTLE ROCK, ARKANSAS 72203-0867 www.swl.usace.army.mil

January 28, 2020

Regulatory Division

NATIONWIDE PERMIT NO. SWL 2019-00305

Mr. John Fleming Division Head, Environmental Division Arkansas Department of Transportation PO Box 2261 Little Rock, Arkansas 72203-2261

Dear Mr. Fleming:

Please refer to your recent request concerning Department of the Army permit requirements pursuant to Section 404 of the Clean Water Act. You requested authorization for the placement of dredged and fill material in waters of the United States associated with widening and relocating a segment of State Highway 255 near Barling. State Highway 255 will be relocated to include Frontier Road. Proposed improvements include four 11-foot-wide lanes with a 12-foot-wide painted median, and one segment will add 4-foot-wide bicycle lanes and 5foot-wide sidewalks. The total length of the project is 2.3 miles and will require the acquisition of approximately 7.2 acres of additional right-of-way and the relocation of two businesses. The project will cross six unnamed streams and permanently adversely impact approximately 2.607 linear feet (0.48 acres) of stream. The project may affect but is not likely to adversely affect the Northern Long-eared Bat (Myotis septentrionalis) and American Burying Beetle (Nicrophorus americanus). There are no cultural resources impacts. The project was approved as a Tier 3 Categorical Exclusion by the Federal Highway Administration on December 13, 2018. The project is located on State Highway 225, between Barling and Fort Chaffee in sections 4, 5 and 6, T. 7 N., R. 31 W., Sebastian County, Arkansas. A vicinity map, project location map, stream location maps and stream impacts worksheet are enclosed.

The proposed activities are authorized by Department of the Army Nationwide Permit (NWP) No. 23 (copy enclosed), provided that the following Special Conditions and General Conditions therein are met. For your convenience, we have highlighted the General Conditions of the NWP that are the most pertinent to your project. Please pay particular attention to General Condition No. 12 which stipulates that appropriate erosion and siltation controls be used during construction and all exposed soil be permanently stabilized. Erosion control measures must be implemented before, during and after construction. You should become familiar with the conditions and maintain a copy of the permit at the worksite for ready reference. If changes are proposed in the design or location of the project, you should submit revised plans to this office for approval before construction of the change begins.

Special Conditions:

1. ArDOT agrees to mitigate for the adverse impacts to 2,607 linear feet of streams with 5,119.5 stream credits from an approved mitigation bank before construction of the project begins. ArDOT will provide documentation of the mitigation bank transaction to the U.S. Army Corps of Engineers Little Rock District Transportation Program Manager.

2. ArDOT agrees to prohibit the clearing of trees within the project area from April 1 through November 15 to avoid potential impacts to the Northern Long-eared Bat.

3. ArDOT agrees to consult with the U.S. Fish and Wildlife Service prior to clearing trees on off-site areas to avoid potential impacts the Northern Long-eared Bat and American Burying Beetle.

For your information, we have enclosed a copy of the Arkansas Department of Environmental Quality (ADEQ) Section 401 Water Quality Certification conditions, which are conditions of your permit. If you have any questions concerning compliance with the conditions of the 401 certification, you should contact Ms. Melanie Treat or Mr. Jim Wise at the ADEQ, Water Division, 5301 Northshore Drive, North Little Rock, Arkansas 72118, telephone (501) 682-0040.

Also, in order to fully comply with the conditions of the NWP, you must submit the enclosed compliance certification within 30 days of completion of the project. This is required pursuant to General Condition No. 30 of the permit.

The NWP determination will be valid until March 18, 2022. If NWP No. 23 is modified, suspended, or revoked during this period, your project may not be authorized unless you have begun or are under contract to begin the project. If work has started or the work is under contract, you would then have twelve (12) months to complete the work.

Your cooperation in the Regulatory Program is appreciated. If you have any additional questions about this permit or any of its provisions, please contact Mr. Johnny McLean at (501)

324-5295 and refer to Permit No. SWL 2019-00305, State Highway 255 widening and relocation between Barling and Fort Chaffee (ArDOT Project No. 040716).

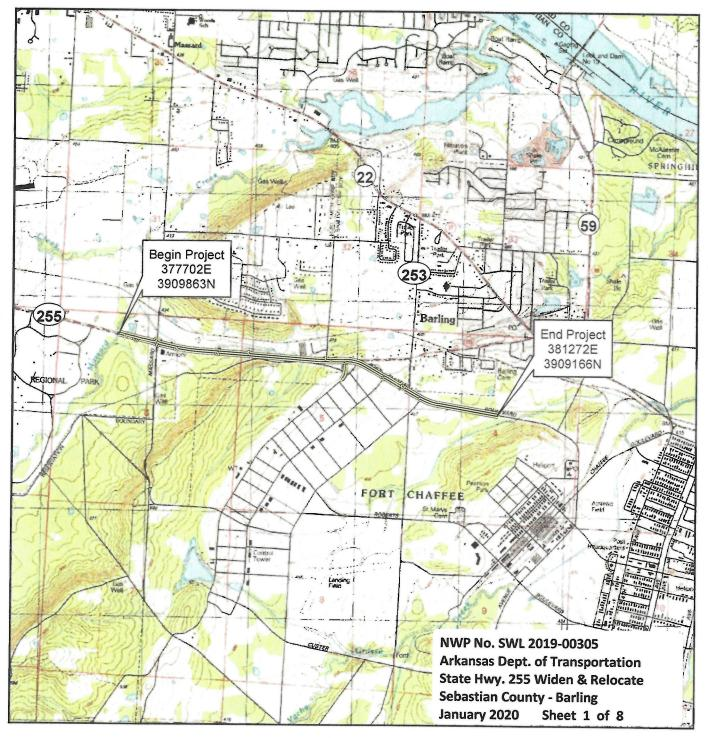
Sincerely,

Sarah Chitwood Chief, Regulatory Evaluation Branch


Enclosures

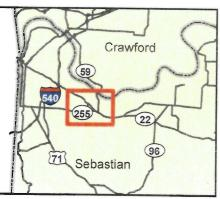
Copy Furnished:

Ms. Melanie Treat, Arkansas Department of Environmental Quality, w/cy encls. Mr. Lindsey Lewis, U.S. Fish & Wildlife Service, w/cy encls. Regulatory Enforcement, w/cy encls.











1,200

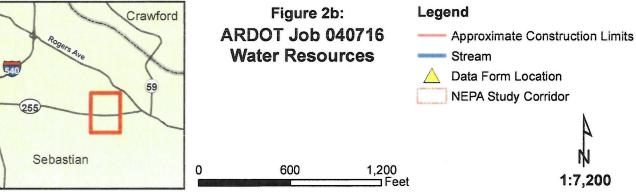
Sebastian

0

600

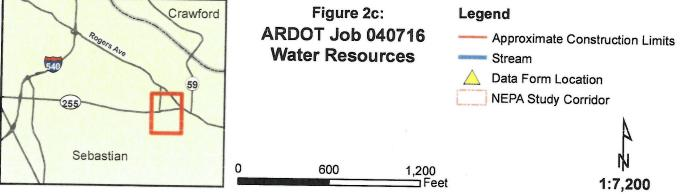


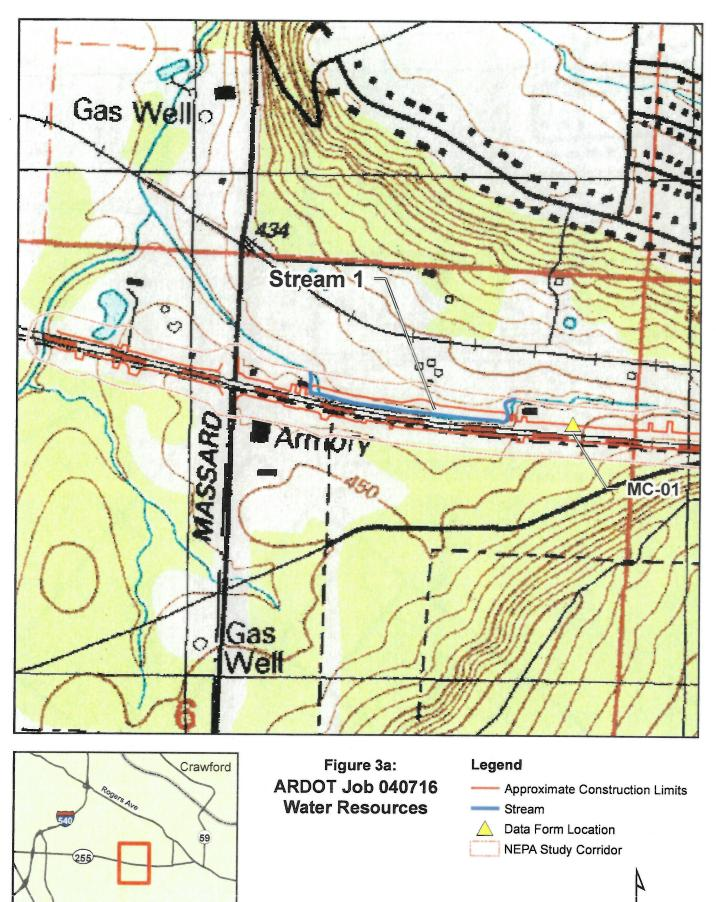












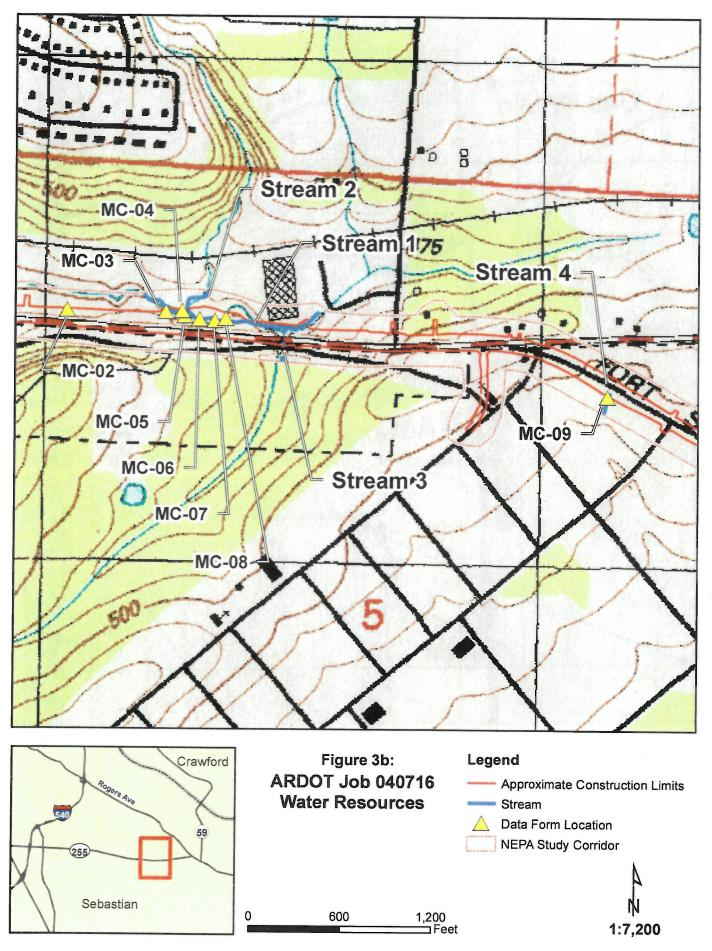
1,200

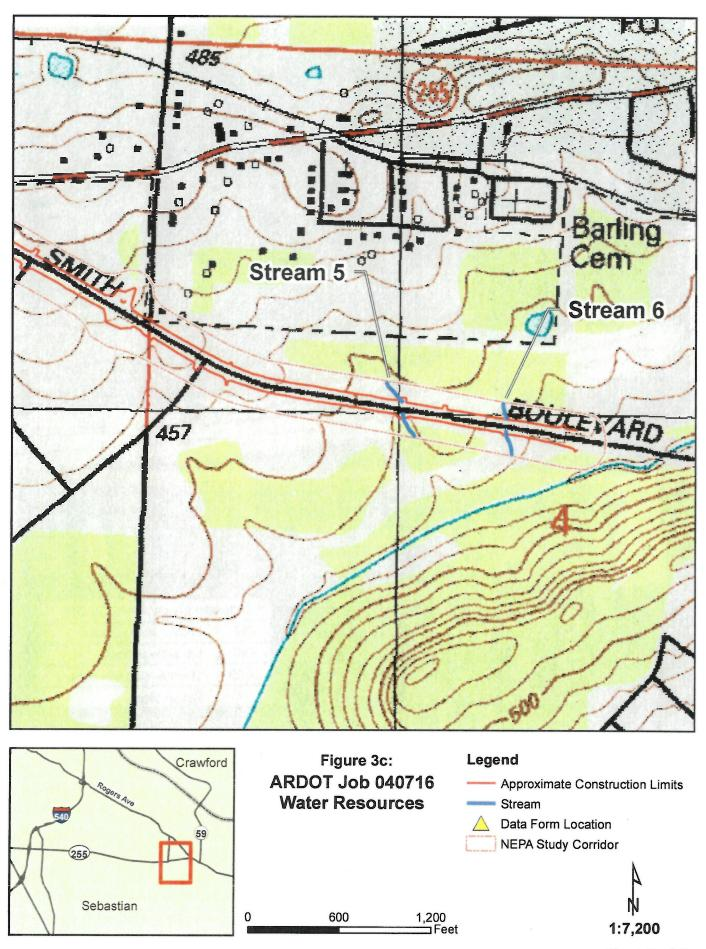
Sebastian

0

600







Sheet 7 of 8

LITTLE ROCK STREAM METHOD ADVERSE IMPACT FACTORS FOR RIVERINE SYSTEM WORKSHEET

Stream	Ephemeral *				Intermitter	t	2	Perennial - OHWM Width			
Туре		-						<15'	15' - 30'	>30'	
Impacted		0.1			0.4		0.4	0.6	0.8		
Priority		Tertiary			Secondary	÷			Primary		
Area		0.1			0.4				0.8		
Existing	Fun	ctionally Impa	aired	M	Ioderately Fun	ctional		Fi	ally Function	al	
Condition		0.1			0.8				1.6		
Duration		Temporary 0.05			Recurrent 0.1				Permanent 0.3		
Activity (Clearing	Utility Crossing/Bridg	Below	Armor	Detention	-	-	Impound-me	Pipe	Fill	
		e Footing	Grade			ca		nt	>100'		
	0.05	_	Culvert		0.75	Cha		(Dam)	2.2	9.5	
		1001 225	0.3	0.5	0.75	1.	-	2.0	2.2	2,5	
Cumulative Linear	<100'	100' - 200'	201' - 500'	501' - 100	- 1	, , , , , , , , , , , , , , , , , , ,		000 linear feet			
Impact	0	0.05	0.1	0.2				F of impact (e 80 LF of impa		ng	
Impaor	0	0.05	0.1	0.2		Jucior	JUL J,Z	ov Lr oj impa	$\frac{c_{13}-1.1}{2}$		
Factors	Net Impact Area		Net Impact Area		Net Impact Area Net		t Impact Area Net I		pact Area		
Stream Type Impacted	Perennial <15'		Perennial <15'		Perennial <15'						
Priority Area	Tertiary		Tertiary		Tertiary				· · · · · · · · · · · · · · · · · · ·		
Existing Conditions	Funct. In	npaired	Funct. Impaired		Mod. Functional						
Duration	Permane	nt	Permanent I		Permanent						
Activity	Armor		Fill	Fill							
Cumulative Linear Impact					0.5						
Sum of Factors (M)		1.3	3.3	}	4.1						
Linear Feet of Stream Impacted in Reach (LF)	ed 1379 98		7	7 17							
M x LF	1	792.7	3257	7.1	69.7			0		0	
		Column		Reset Column		Reset Column		Reset Column			

Notes:

Stream 1 enters the project right-of-way in two seperate locations and is calculated in columns one and two, Stream 2 is calculated in column three.

1



MAR 16 2017

Colonel Robert G. Dixon District Commander U.S. Army Corps of Engineers P.O. Box 867 Little Rock, Arkansas 72203-0867

RE: Public Notice: Re-issuance of Nationwide Permits

Dear Colonel Dixon:

The Arkansas Department of Environmental Quality (ADEQ) has completed its review of the above referenced public notice for re-issuance of the U.S. Army Corps of Engineers Nationwide Permits (NWPs) for the State of Arkansas.

ADEQ has determined that there is a reasonable assurance that the activities covered under most these NWPs will be conducted in a manner which, according to the Arkansas Pollution Control and Ecology Commission's Regulation No.2, will not physically alter a significant segment of the waterbody and will not violate the water quality criteria.

Therefore, pursuant to §40l(a)(1) of the Clean Water Act, the ADEQ hereby **issues** water quality certification for all NWPs with the exception of NWPs 14, 29, and 43, contingent upon the following conditions:

- An individual water quality certification request must be submitted to ADEQ for Activities which may impact Extraordinary Resource Waters, Ecologically Sensitive Waterbodies, and Natural Scenic Waterways and their tributaries (within 1 mile) as defined in Regulation No. 2, Water Quality Standards.
- 2) The applicant shall contact ADEQ to determine if a Short Term Activity Authorization (STAA) is needed when performing work in the wetted area of any waterbody. More information can be obtained by contacting the Water Division Planning Section of ADEQ at 501-682-0946.
- 3) The applicant shall implement all practicable best management practices (BMPs) to avoid excessive impacts of sedimentation and turbidity to the surface waters.
- 4) The applicant will take all reasonable measures to prevent the spillage or leakage of any chemicals, oil, grease, gasoline, diesel, or other fuels. In the unlikely event such spillage or leakage occurs, the applicant must contact ADEQ immediately.
- 5) The applicant shall limit construction to low flow periods as much as possible to minimize adverse effects on water quality and aquatic life.

6) If a construction site will disturb equal to or greater than one (1) acre and less than five (5) acres, the applicant shall comply with the requirements in Reg.6.203 for Stormwater discharge associated with a small construction site, as defined in APC&EC Regulation No. 6. If the construction site will disturb five (5) acres or more, the applicant shall comply with the terms of the Stormwater Construction General Permit Number ARR 150000 prior to the start of construction. BMPs must be implemented regardless of the size. More information can be obtained by contacting the NPDES Stormwater Section of ADEQ at (501) 682-0621.

For NWPs 14, 29, and 43, where a Pre-Construction Notification (PCN) is required, in addition to conditions 1-6 listed above, an individual water quality certification request must be submitted to ADEQ in cases and the activity occurs in:

- a. Waterbodies on the most currently approved 303(d) list for turbidity/siltation, including tributaries of the listed stream (within 1 mile) and waters upstream of the listed segment (within 1 mile).
- b. Waterbodies with an approved Total Maximum Daily Load (TMDL) for turbidity/siltation, including their tributaries (within 1 mile) and waters upstream of the listed segment (within 1 mile).

If you have additional questions regarding this certification, please contact Ms. Lazendra Hairston at (501) 682-0946.

Sincerely,

Caleb Osborne Associate Director, Office of Water Quality

cc: Elaine Edwards, Chief Regulatory Division USACE Jim Ellis, Project Manager USACE Wanda Boyd, U.S. EPA,

PERMITTEE COMPLIANCE CERTIFICATION

PERMIT NO.: SWL 2019-00305, State Highway 255 widening and relocation between Barling and Fort Chaffee (ArDOT Project No. 040716)

NWP/S NO.: 23

PERMITTEE NAME: ArDOT

DATE OF ISSUANCE: _____

PROJECT MANAGER: Johnny McLean

Upon completion of the activity authorized by this permit and any mitigation required by the permit, sign this certification and return it to the following address:

US Army Corps of Engineers, Little Rock ATTENTION: CESWL-RD PO Box 867 Little Rock, Arkansas 72203-0867

Please note that your permitted activity is subject to a compliance inspection by a US Army Corps of Engineers representative. If you fail to comply with this permit, you are subject to permit suspension, modification, or revocation.

I hereby certify that the work authorized by the above referenced permit has been completed in accordance with the terms and conditions of the said permit, and required mitigation was completed in accordance with the permit conditions.

DATE WORK COMPLETED: _____

SIGNATURE OF PERMITTEE

DATE