

ARDOT.gov | IDriveArkansas.com | Scott E. Bennett, P.E., Director 10324 Interstate 30 | P.O. Box 2261 | Little Rock, AR 72203-2261 | Phone: 501.569.2000

INTEROFFICE MEMORANDUM

March 12, 2020

TO:

Master Files

FROM:

John Fleming, Division Head, Environmental Division

SUBJECT:

2020 Pavement Preservation Program Projects

Multiple Jobs and FAP Numbers

Various Counties

Tier 1 Categorical Exclusion

After appropriate environmental review, it has been determined that the subject jobs are a Tier 1 Categorical Exclusion as described by the ARDOT/FHWA Programmatic Agreement on Categorical Exclusion Documentation and Processing. Public hearings will not be offered for these projects.

The purpose of these projects is to preserve and rehabilitate the highways. A table listing the projects, their locations, and type of work involved is attached, along with cultural resources clearances. No endangered species will be affected by the proposed projects. No Section 404 permits will be required.

The projects will not involve relocations, endangered species, prime farmlands, wetlands, underground storage tanks, hazardous materials, any environmental justice issues, or cultural resources. The projects have been determined to generate minimal air quality impacts for Clean Air Act criteria pollutants and have not been linked with any special mobile source air toxic concerns.

JF:JG:am

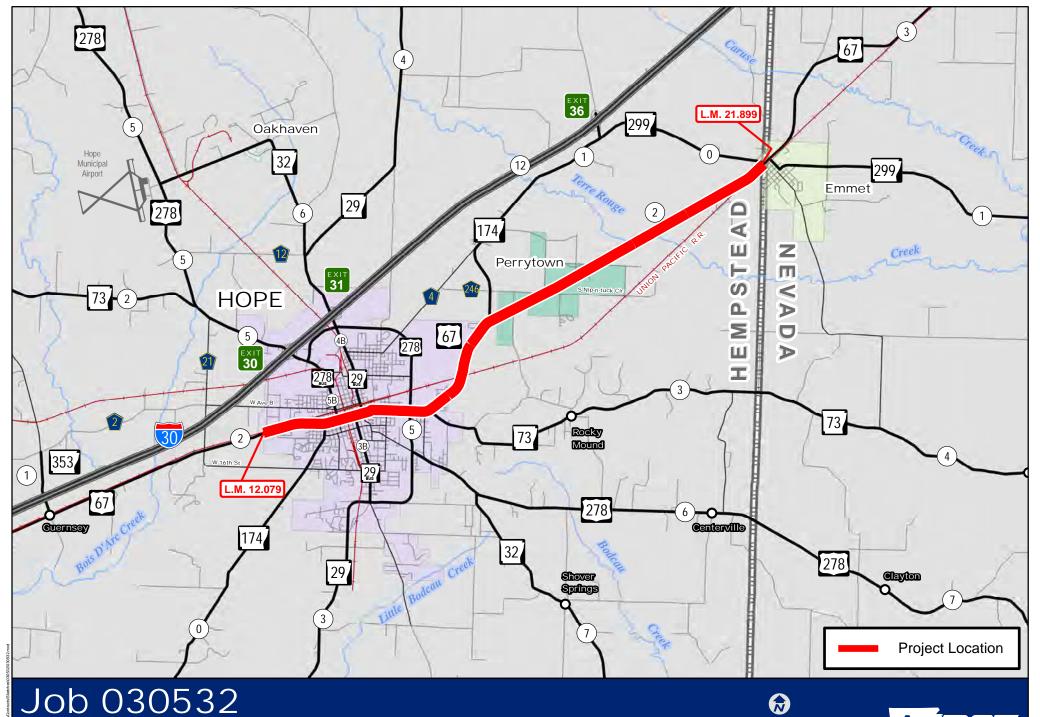
Attachments:

List of Projects
Project Location Maps
Cultural Resources Clearances
Environmental Study Checklist

c: Program Management Right of Way Districts 3, 5, 7, 9, 10 FHWA

2020 Pavement Preservation Projects

| Job Number | FAP No. | Job Name | County | Route/Section | Scope | |
|---------------|---------------|--|-----------------------|---------------------------------------|---|--|
| 030532 | 9990 | W. Hope City Limits – Hwy. 299 (S) | Hempstead | Hwy. 67, Sec. 2 | Thin Overlay/ Mill & Inlay/ Overlay/ Joint Tape | |
| 050396 | 9990 | Hwy. 69B – Hwy. 25 (Batesville) (S) | Independence | Hwy. 167, Sec. 18 | Mill & Inlay | |
| 050401 | 9990 | Hwy. 157 – Tuckerman (S) | Jackson | Hwy. 367, Sec. 21 | Mill & Inlay/ Joint Tape | |
| 070494 | 9990 | Hwy. 167B – Hwy. 7 (S) | Union | Hwy. 7, Sec. 2S | UTBWC | |
| 090528 | 9990 | Garfield - Carroll Co. Line (S) | Benton | Hwy. 62, Sec. 2 | Patching & UTBWC | |
| 090530 | 9990 | Hwy. 5 - Hwy. 62B (S) | Baxter | Hwy. 62, Sec. 11 | 2" Overlay (Mill HFST areas & Overlay) | |
| 090532 | 9990 | Hwy. 62 – South (S) | Boone | Hwy. 65, Sec. 1 | Overlay/ Mill & Overlay | |
| 090533 | 9990 | Boone Co. Line – East (S) | Marion | Hwy. 62, Sec. 8 | Thin Overlay | |
| 100982 | 9990 | Reyno North & South (Sel. Secs.) (S) | Clay & Randolph | Hwy. 67, Sec. 20 | Diamond Grinding | |
| 101019 | NHPP-9227(85) | Hwy. 18 – I-555 (Jonesboro) (S) | Craighead | Hwy. 49, Sec. 3 | Mill & Inlay | |
| 101031 | 9990 | Hwy. 141 – Paragould (S) | Greene | Hwy. 412, Sec. 8 | UTBWC/ Mill & Inlay | |
| 101036 | 9990 | Lawrence Co. Line – S. of Bono (S) | Craighead & Greene | Hwy. 63, Sec. 6 | UTBWC/ Thin Overlay | |
| 101046 | 9990 | Hwys. 115 & 117 Impvts. (Sel. Secs.) (S) | Lawrence | Hwy. 115, Sec. 2; Hwy. 117, Sec. 1 | Level and Chip Seal | |

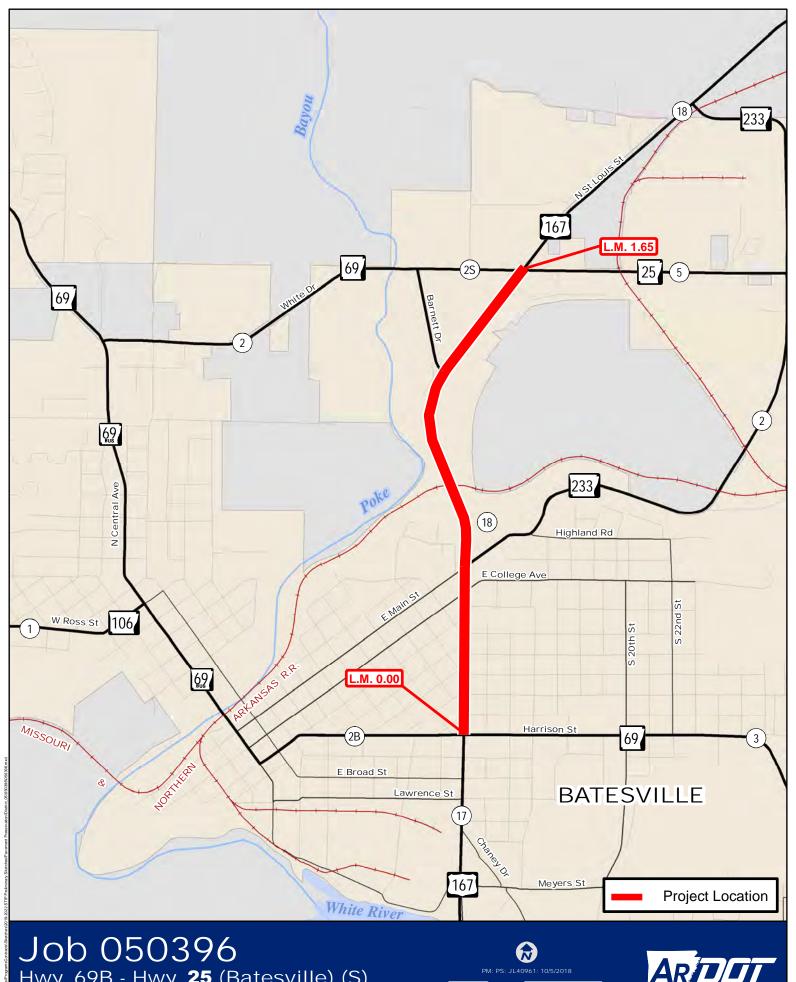


W. Hope City Limits - Hwy. 299 (S) Hwy. 67, Sec. 2

Hempstead County





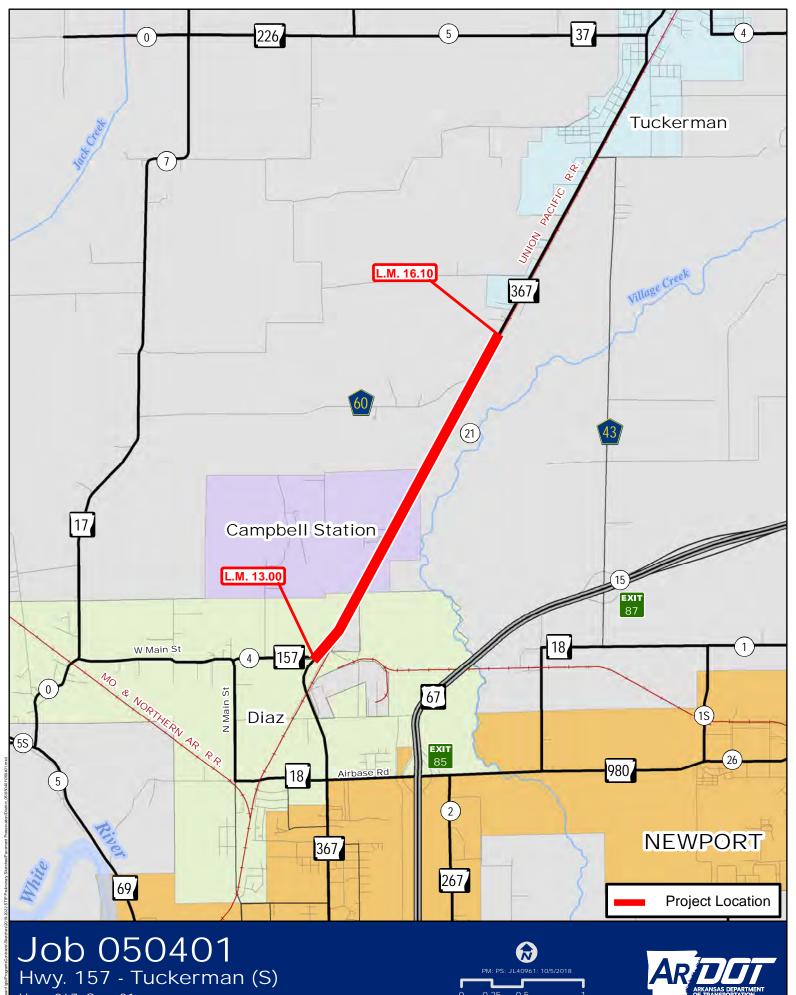


Hwy. 69B - Hwy. 25 (Batesville) (S)

Hwy. 167, Sec. 18 **Independence County**



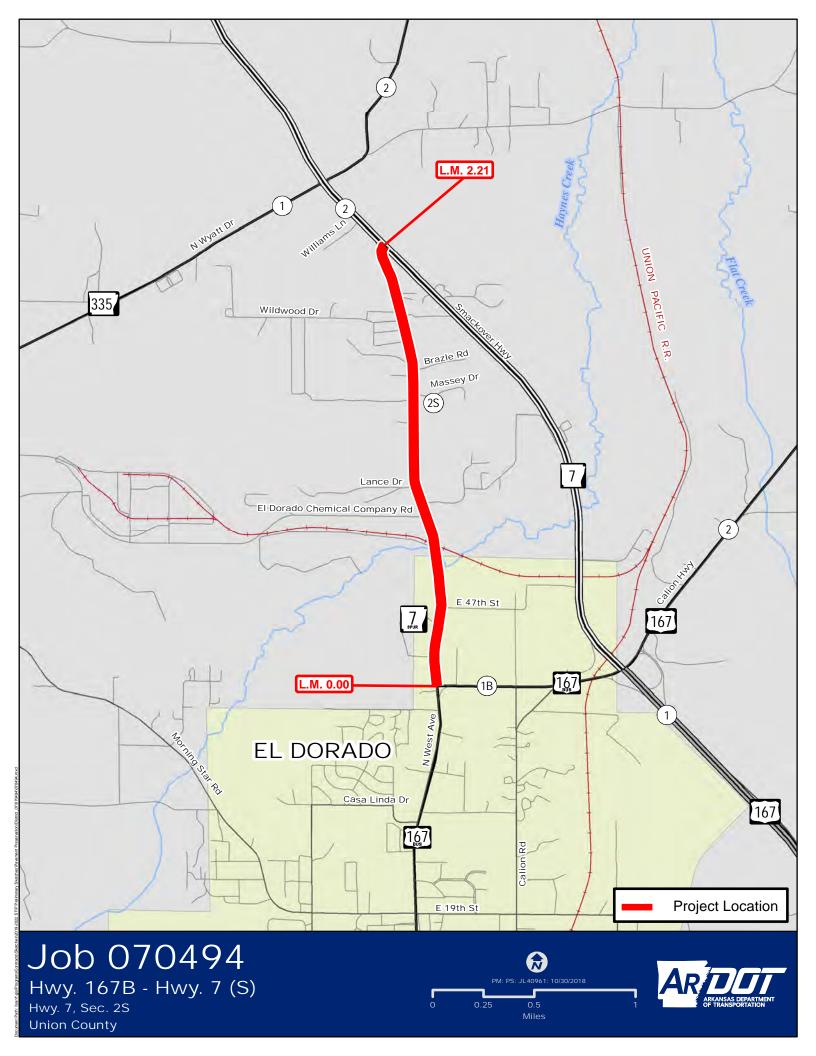


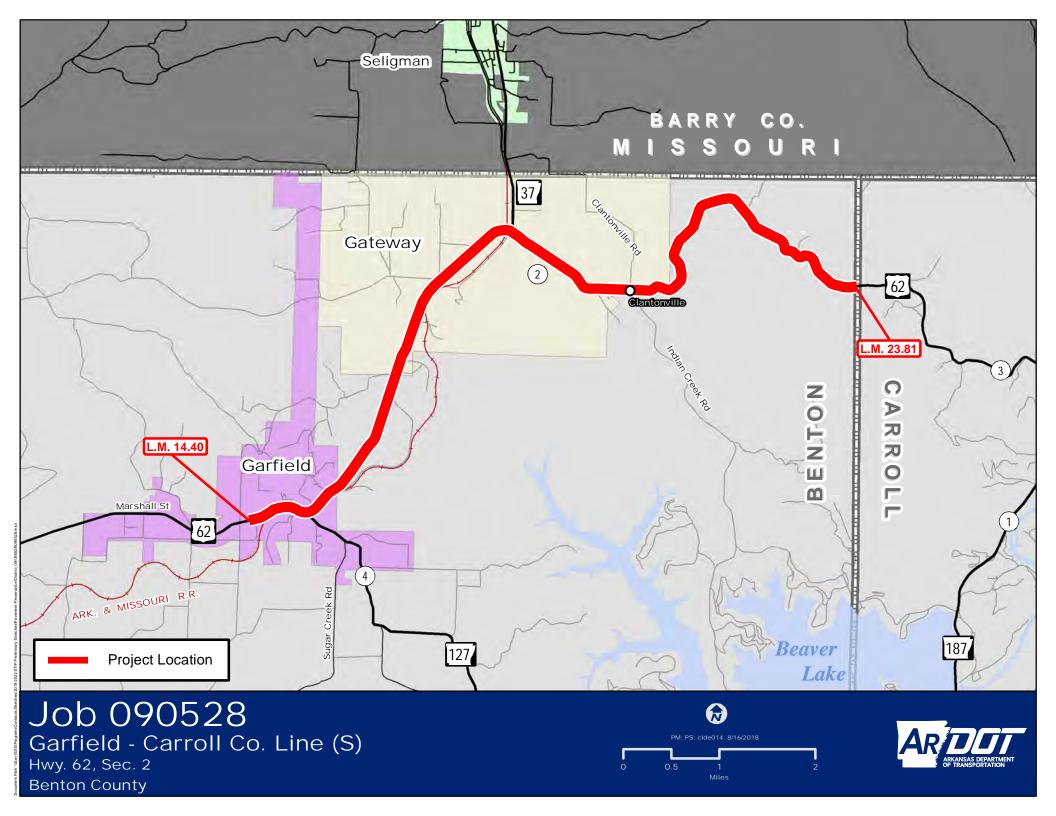


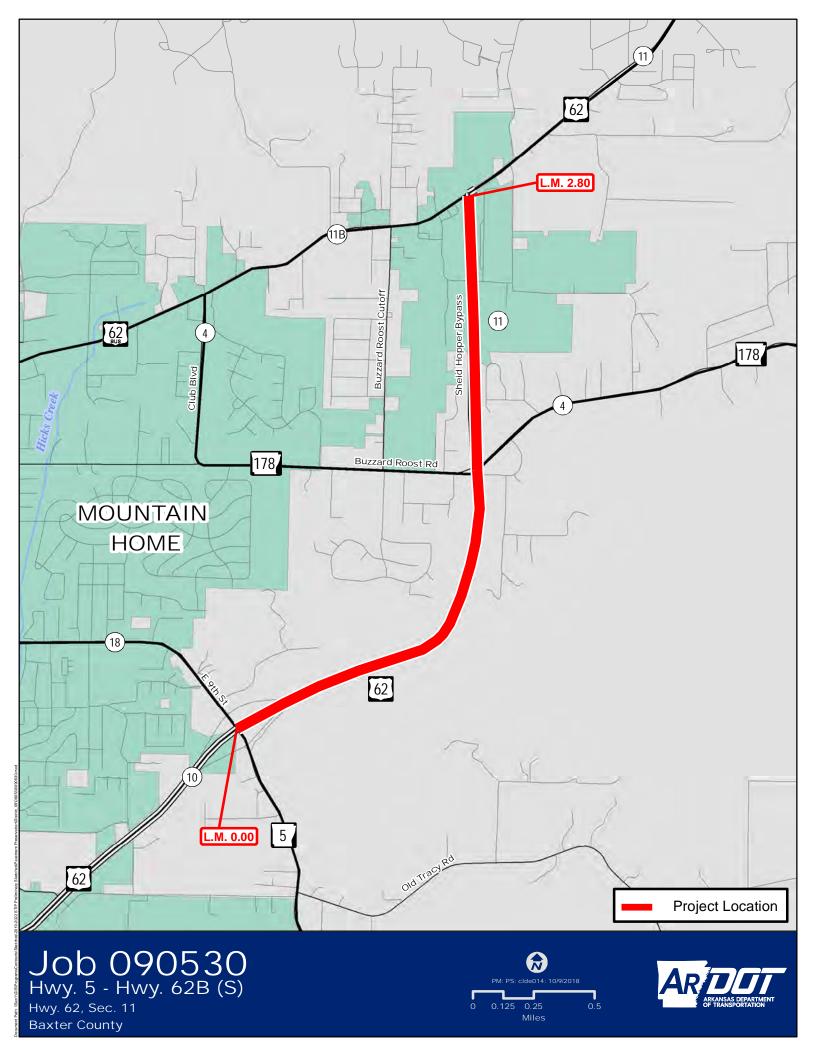
Hwy. 367, Sec. 21 Jackson County

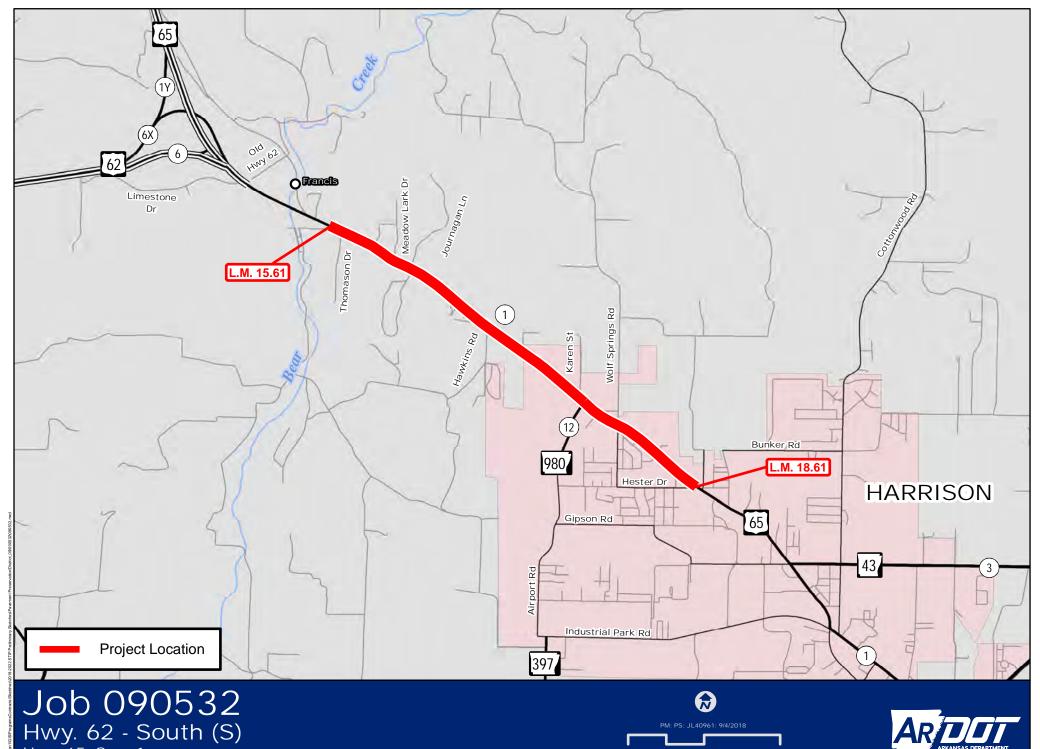








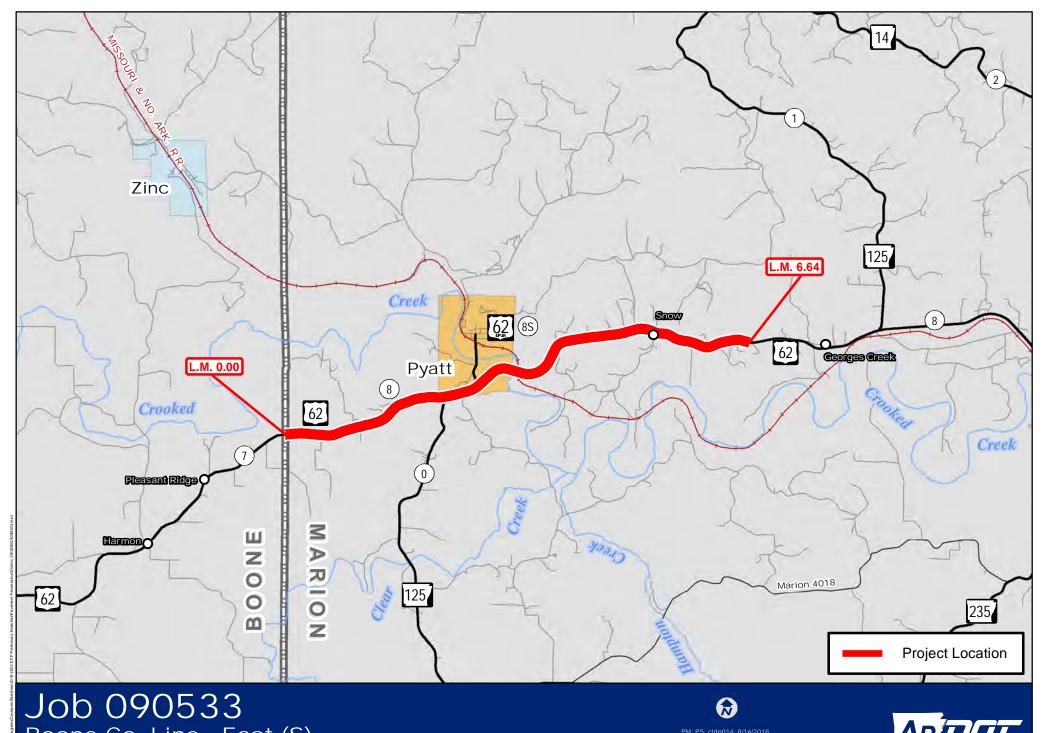




Job 090532 Hwy. 62 - South (S) Hwy. 65, Sec. 1 **Boone County**



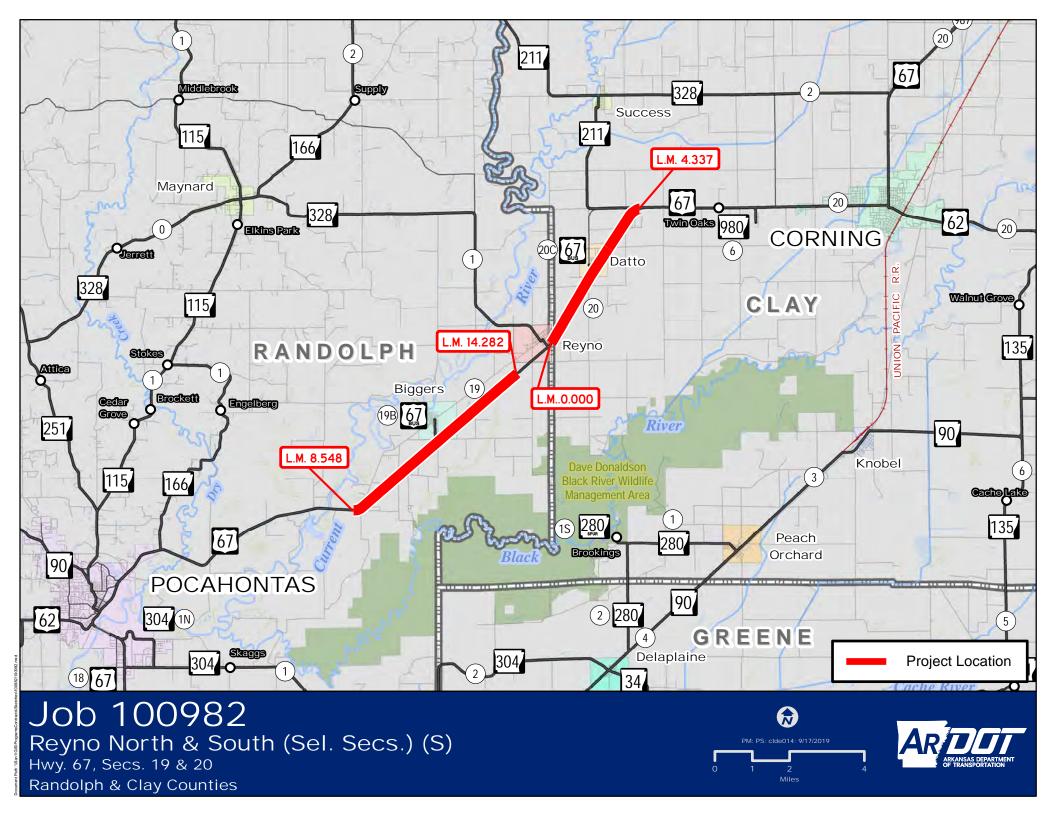


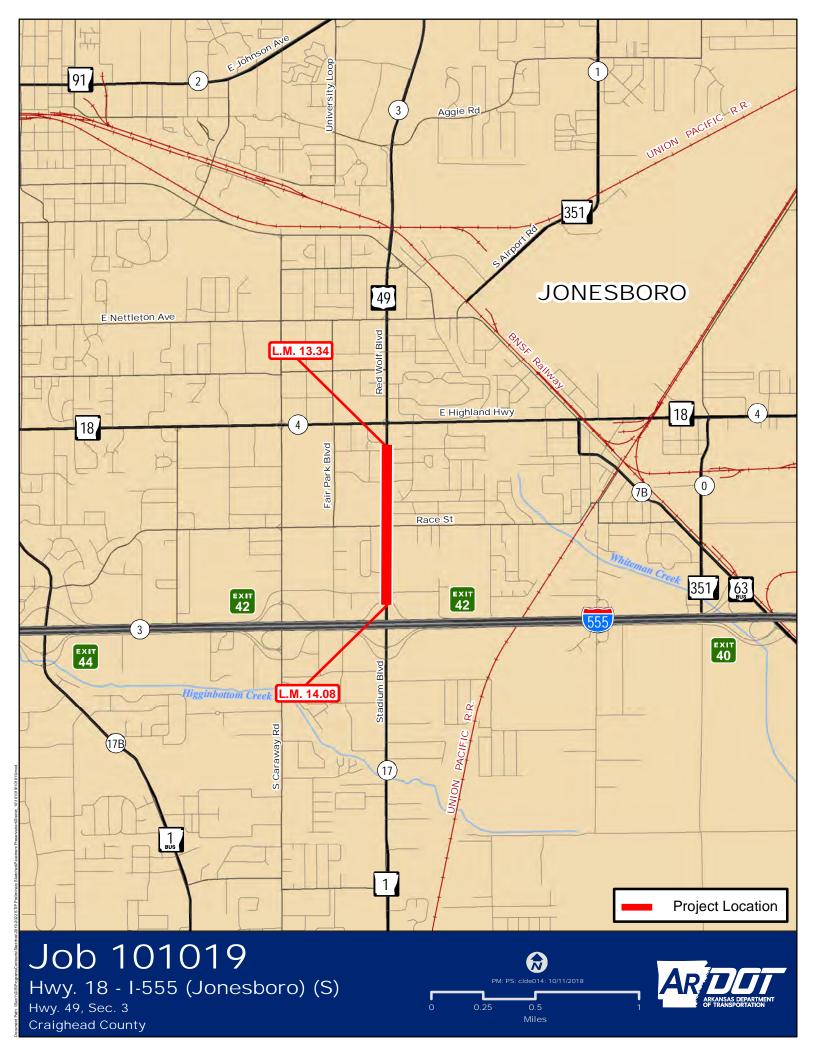


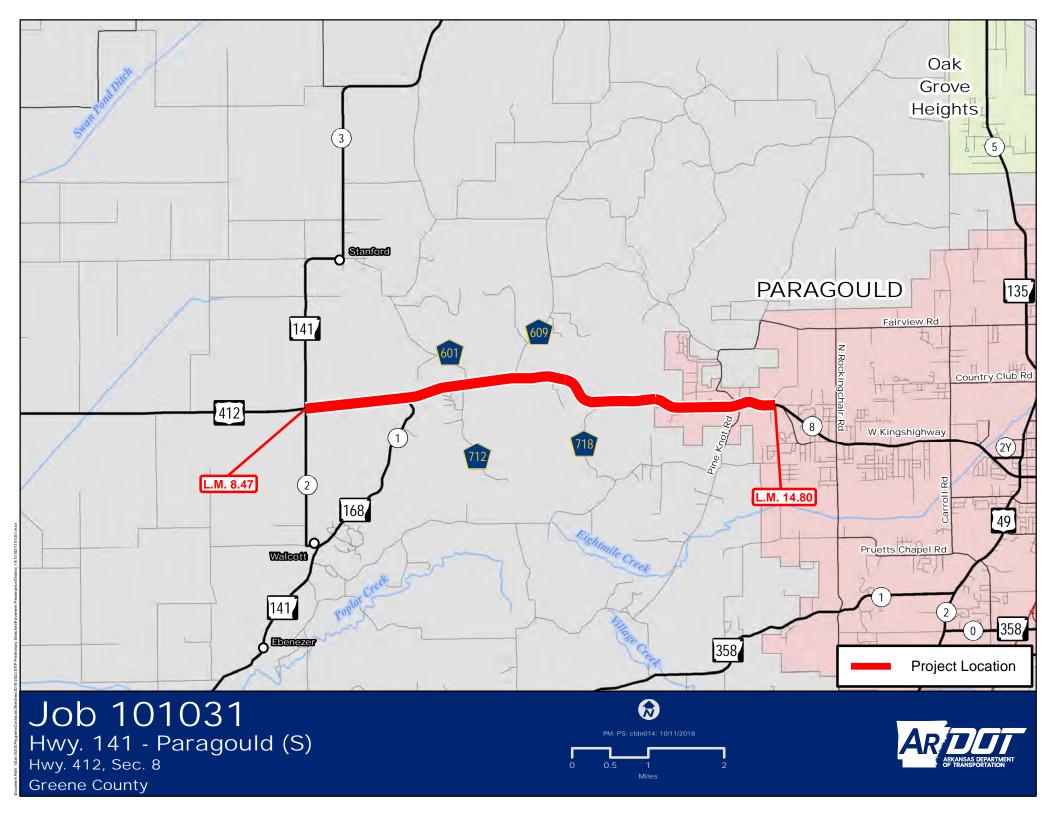
Boone Co. Line - East (S) Hwy. 62, Sec. 8 **Marion County**

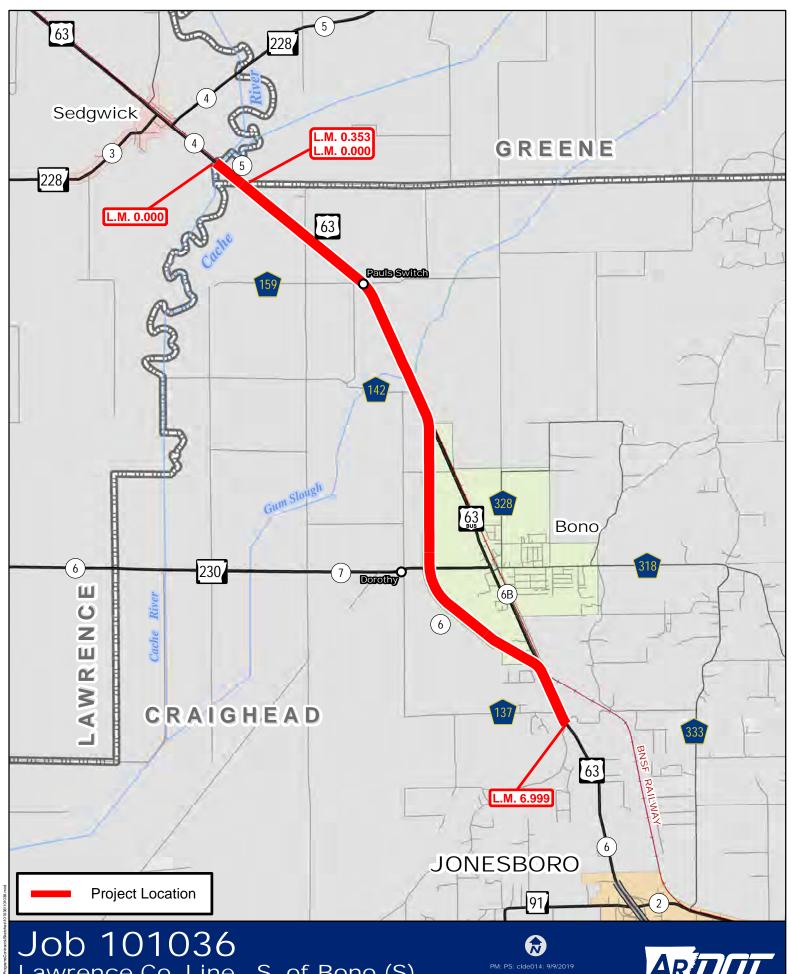










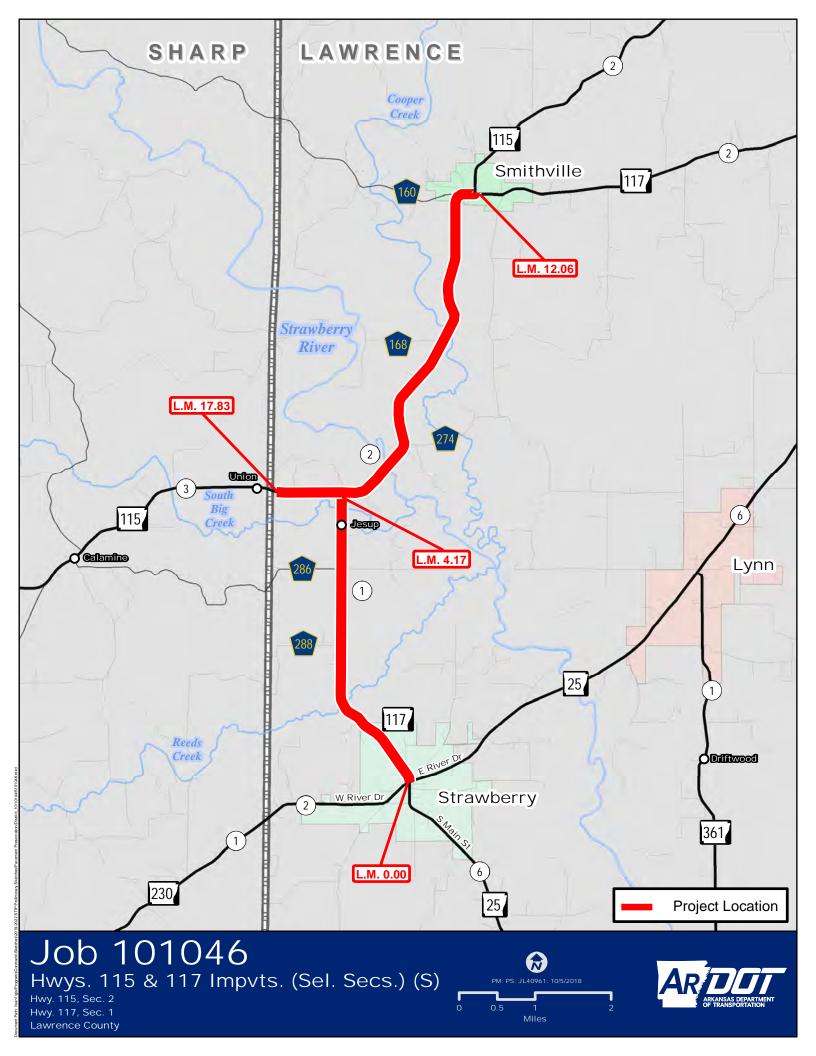


Lawrence Co. Line - S. of Bono (S)

Hwy. 63, Secs. 5 & 6 Greene & Craighead Counties









ARDOT.gov | IDriveArkansas.com | Scott E. Bennett, P.E., Director

10324 Interstate 30 | P.O. Box 2261 | Little Rock, AR 72203-2261 Phone: 501.569.2000 | Voice/TTY 711 | Fax: 501.569.2400

IDS4\$5

February 12, 2020

Secretary Stacy Hurst Arkansas Historic Preservation Program 1100 North Street Little Rock, Arkansas 72201

AHPP FER 1 2 2020

RE: Pavement Preservation Jobs Various Routes & Sections Various Counties

Dear Secretary Hurst:

The Arkansas Department of Transportation (ARDOT) proposes to mill and inlay on the existing paved surface for different highways across the state. All work will occur inside the existing ARDOT right-of-way. Jobs with these types of activities are referred to as pavement preservation.

These activities are not covered by the existing 1999 Memorandum of Agreement when historic properties are on or adjacent to the project. As agreed upon during phone correspondence with Eric Mills on January 15, 2020, the table on the following page is presented to address the pavement preservation jobs with recorded historic properties and National Register of Historic Places unevaluated archeological sites, cemeteries, and bridges. It is ARDOT's opinion that these jobs have no potential to cause effect to historic properties pursuant to 36 CFR 800.3(1).

If you have any questions or need additional information, contact Jason Kennedy of my staff at (501) 569-2038.

No known historic properties will be affected by this undertaking. This effect determination could change

w information come to light.

Sincerely.

John Fleming Division Head

Environmental Division

JF:KB:JK:cb

Pavement Preservation Jobs Page 2 of 3

| Job Number | Job Name | County | Route | Sec | Log Miles | Activity Type | Historic Properties, Sites, & Bridges |
|---------------|--|------------------|-------|-----|--------------------|---|---|
| 030532 | W. Hope City Limits – Hwy. 299 (S) | Hempstead | 67 | 2 | 12.079 – 21.917 | Thin Overlay, Mill & Inlay, Overlay/ Joint Tape | 3HE0447; HE0379; HE0400; HE0528; HE0539, HE0575; HE0771; HE0976, Hope Commercial District; Mt. Olive Cemetery M1217 (446502.16, 3725514.78) |
| 050396 | Hwy. 69B - Hwy. 25 (Batesville) (S) | Independen ce | 167 | 18 | 0.000- 1.760 | Mill & Inlay | 3IN0038; 3IN0133; 3IN0372; 3IN1285; IN0240 |
| 050401 | Hwy. 157 – Tuckerman (S) | Jackson | 367 | 21 | 11.304- 14.396 | Mill & Inlay/ Joint Tape | JA0534; JA0555 M1252 (659613.14, 3949386.14) |
| 090528 | Garfield - Carroll Co. Line (S) | Benton | 62 | 2 | 14.390- 23.801 | Patching & UTBWC | 3BE0941; 3BE0942; 3BE0943; 3BE0944; 3BE0945; 3BE0946; CR1108; BE3146; Clantonville Cemetery/3BE0794/BE1247 M1095 (416364.77, 4038733.32) M1096 (416941.32, 4038456.73) |
| 090530 | Hwy. 5 – Hwy. 62B (S) | Baxter | 62 | 11 | 0.000- 2.792 | Mill & Overlay | 3BA0220; 3BA0221 |
| 090532 | Hwy. 62 – South (S) | Boone | 65 | 1 | 15.688- 18.664 | Overlay/ Mill & Overlay | 3BO0255; BO0094 X0401 (485198.89, 4015263.77) |

| Job Number | Job Name | County | Route | Sec | Log Miles | Activity Type | Historic Properties, Sites, & Bridges |
|---------------|--|--------------------|-------|------------|--|------------------------|---|
| 090533 | Boone Co. Line – East (S) | Marion | 62 | 8 | 0.000- 6.634 | Thin Overlay | Crooked Creek Bridge/MR0054/ 02469 02469 (514752.84, 4011259.81) M1110 (517459.90, 4012127.22) |
| 090587 | Missouri State Line – Gentry (Sel. Secs.) (S) | Benton | 59 | 1 | 0.000- 1.700; 6.737- 9.7859; 11.002- 19.150 | Overlay | 3BE0731; BE3036; BE3237; BE3641; Sulphur Springs Park Reserve Historic District 01100 (370317.69, 4028886.54) 01998 (370739.92, 4024839.18) 01999 (369980.01, 4023597.84) M1057 (369097.01, 4021768.13) |
| 100982 | Reyno North & South (Sel. Secs.) (S) | Clay & Randolph | 67 | 19 & 20 | 8.548- 14.282; 0.000- 4.337 | Diamond Grinding | RA0051 (Biggers to Datto Segment) 03043 (699658.03, 4024376.59) |
| 101019 | Hwy. 18 – I-555 (Jonesboro) (S) | Craighead | 49 | 1 | 13.414- 14.245 | Mill & Inlay | X0262 (710590.10, 3965409.89) |
| 101031 | Hwy. 141 – Paragould (S) | Greene | 412 | 8 | 8.444- 14.860 | UTBWC/ Mill & Inlay | 3GE0442; 3GE0443; 3GE0444; 3GE0445; Shiloh Cemetery/3GE0488 |



ARDOT.gov | IDriveArkansas.com | Scott E. Bennett, P.E., Director 10324 Interstate 30 | P.O. Box 2261 | Little Rock, AR 72203-2261 | Phone: 501.569.2000

INTEROFFICE MEMORANDUM

January 21, 2020

TO: Job File

FROM: Richard Jenkins, Cultural Resources

SUBJECT: Cultural Resources Clearance

Job Number 070494 Hwy. 167B – Hwy. 7 (S) Route 7, Section 2S

Union County

The Arkansas Department of Transportation (ARDOT) proposes to rehabilitate a portion of Highway 167B in Union County. No new right-of-way (ROW) will be acquired.

An examination of the Arkansas Archeological Survey's records was conducted for previously recorded archeological sites and was negative. A records evaluation of the Arkansas Historic Preservation Program's database for historic properties was also negative. The El Dorado West and Smackover topographic quadrangle maps were examined for cemeteries, likely historic structures, and landforms conducive to hold archeological sites along the project's route; none were found. The General Land Office map showed no cultural features near the project. The 1936 Union County Highway map shows few structures near this project.

The proposed road improvements will occur in previously disturbed areas inside the current ARDOT ROW. No cultural resources are expected to be impacted. This project is subject to the 1999 MOA and fall under the exempted Work Category "Resurfacing." The project is not considered an undertaking and requires no further work or Section 106 review.



ARDOT.gov | IDriveArkansas.com | Scott E. Bennett, P.E., Director 10324 Interstate 30 | P.O. Box 2261 | Little Rock, AR 72203-2261 | Phone: 501.569.2000

INTEROFFICE MEMORANDUM

January 21, 2020

TO: Job File

FROM: Richard Jenkins, Cultural Resources

SUBJECT: Cultural Resources Clearance

Job Number 101036

Lawrence Co. Line - S. of Bono (S)

Route 63, Sections 5 & 6

Craighead County

The Arkansas Department of Transportation (ARDOT) proposes to rehabilitate a portion of Highway 63 in Craighead County. No new right-of-way (ROW) will be acquired.

An examination of the Arkansas Archeological Survey's records was conducted for previously recorded archeological sites and was negative. A records evaluation of the Arkansas Historic Preservation Program's database for historic properties was also negative. The Jonesboro and Bono topographic quadrangle maps were examined for cemeteries, likely historic structures, and landforms conducive to hold archeological sites along the project's route; none were found. The General Land Office map showed no cultural features near the project. The 1936 Craighead County Highway map shows few structures near this project.

The proposed road improvements will occur in previously disturbed areas inside the current ARDOT ROW. No cultural resources are expected to be impacted. This project is subject to the 1999 MOA and fall under the exempted Work Category "Resurfacing." The project is not considered an undertaking and requires no further work or Section 106 review.



ARDOT.gov | IDriveArkansas.com | Scott E. Bennett, P.E., Director

10324 Interstate 30 | P.O. Box 2261 | Little Rock, AR 72203-2261 Phone: 501.569.2000 | Voice/TTY 711 | Fax: 501.569.2400

FHWA

February 24, 2020

Secretary Stacy Hurst Arkansas Historic Preservation Program 1100 North Street Little Rock, Arkansas 72201

AHPP FFB 2 4 2020

RE: Job Number 101046 Hwy. 115 & 117 Impvts. (Sel. Secs.) (S) Route 115, Section 2 Route 117, Sections 1, 2, & 2S

Lawrence County

Dear Secretary Hurst:

The Arkansas Department of Transportation (ARDOT) proposes to level and overlay 22.14 miles of Hwys. 115 and 117 in Lawrence County. All work will occur inside of the existing ARDOT right-of-way. Jobs with those types of activities are referred to as pavement preservation.

These activities are not covered by an existing 1999 Memorandum of Agreement when historic properties are on or adjacent to the project. As agreed upon during phone correspondence with Eric Mills on January 15, 2020, the table on the following page is presented to address the above referenced job's recorded historic properties and National Register of Historic Places unevaluated archeological sites, cemeteries, and bridges. It is ARDOT's opinion that this job has no potential to cause effect to historic properties pursuant to 36 CFR 800.3(1).

If you have any questions or need additional information, contact Jason Eads of my staff at (501) 569-2181.

2-27-20

No known historic properties will be affected by this undertaking. This effect determination could change should new information come to light.

Arkansas State Historic Prese

Sincerely,

For John Fleming Division Head

Environmental Division

JF:KB:JE:cb

| Job Number | Job Name | County | Route | Section | Log Miles | Activity Type | Historic Properties, Sites, & Bridges (NAD 83 UTMs) |
|---------------|--|----------|----------|------------------|--|--------------------|--|
| 101046 | Hwys. 115 & 117 Impvts. (Sel. Secs.) (S) | Lawrence | 115; 117 | 2; 1, 2, & 2S | 12.06–17.83; 0.00 – 4.17, 0.00 – 11.00, & 0.00 – 1.26 | Level & Overlay | LW0033, LW0043, LW0089/3LW0541 (Hillhouse Cemetery), LW0106/3LW0761 (Powhatan Cemetery) 3LW0743 (Lancaster Cemetery), 3LW0670, 3LW0545, 3LW733, 03253 (650870.3, 3988324.1) 03467 (649968.2, 3983325.9) 03468 (649931.0, 3987451.3) 05005 (652939.1, 3994119.2) 05006 (660219.2, 3995649.8) 05217 (652184.5, 3991206.3) M1820 (663867.8, 3995626.7) M1821 (665933.4, 3995634.3) |

ARDOT ENVIRONMENTAL VERIFICATION CHECKLIST FOR CONSIDERATION OF POTENTIAL IMPACTS

| Environmental Resource | None | Minimal | Major | Comments-required for each item |
|--|----------------|-----------|---------|--|
| Air Quality | Χ | | | No air quality/MSAT impacts |
| Cultural Resources | Х | | | CR clearances attached |
| Economic | X | | | No adverse impacts |
| Endangered Species | Х | | | No effect determination |
| Environmental Justice/Title VI | Х | | | EJ populations not impacted |
| Fish and Wildlife | Х | | | No impacts due to scope of the project |
| Floodplains | Х | | | No impacts expected |
| Forest Service Property | Х | | | None in project area |
| Hazardous Materials/Landfills | Х | | | No sites in project area |
| Land Use | Х | | | Will not be impacted by project |
| Migratory Birds | Х | | | No impacts expected |
| Navigation/Coast Guard | Х | | | No navigable waterways involved |
| Noise Levels | X | | | No increases due to project |
| Prime Farmland | Х | | | None in project area |
| Protected Waters | Х | | | None occur in project area |
| Public Recreation Lands | Х | | | None in project area |
| Public Water Supply/WHPA | | Х | | SPs as indicated in Remarks |
| Relocatees | Х | | | No relocations |
| Section 4(f)/6(f) | Х | | | 4f/6f resources not impacted |
| Social | Х | | | No impacts to the social environment |
| Underground Storage Tanks | Х | | | No USTs in project area |
| Visual | Х | | | No changes to visual environment |
| Streams | Х | | | No impacts due to the scope of the project |
| Water Quality | Х | | | No impacts due to the scope of the project |
| Wetlands | Х | | | None in the project area |
| Wildlife Refuges | Χ | | | None in the project area |
| ection 401 Water Quality Certif hort-term Activity Authorization ection 404 Permit Required? | | • | | <u>No</u> <u>No</u> <u>No</u> Type N/A |
| emarks: | | | | |
| ater Pollution Control SP requi | <u>red – 0</u> | 50396 and | 1 10104 | 6 |