

## Highway Commission Review and Advisory Subcommittee of the Arkansas Legislative Council

Lorie H. Tudor, P.E.

Director

Arkansas Department of

Transportation

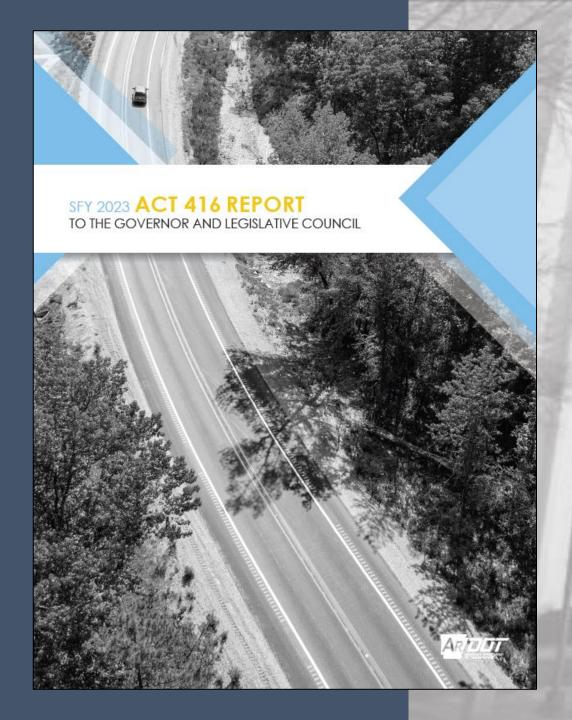
November 13, 2023

## C. Quarterly Land Conveyances Exhibit C

#### D.

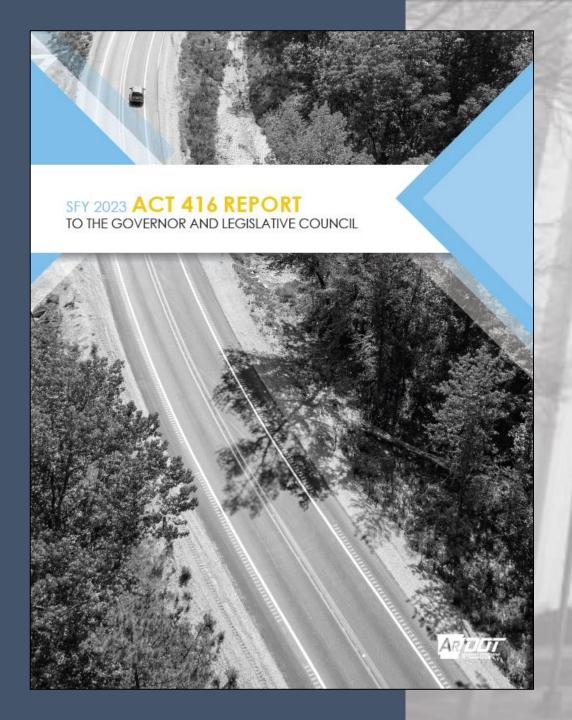
### **Annual Revenue Expenditures Act 416**

Exhibit D



Motor Fuel Tax	\$60M
Electric and Hybrid Vehicle Registration Fees	\$ 2M
Casino	\$35M
Total	\$98M

Preservation of Highways and Bridges
87 projects, 717 miles, 7 bridges, \$89 M

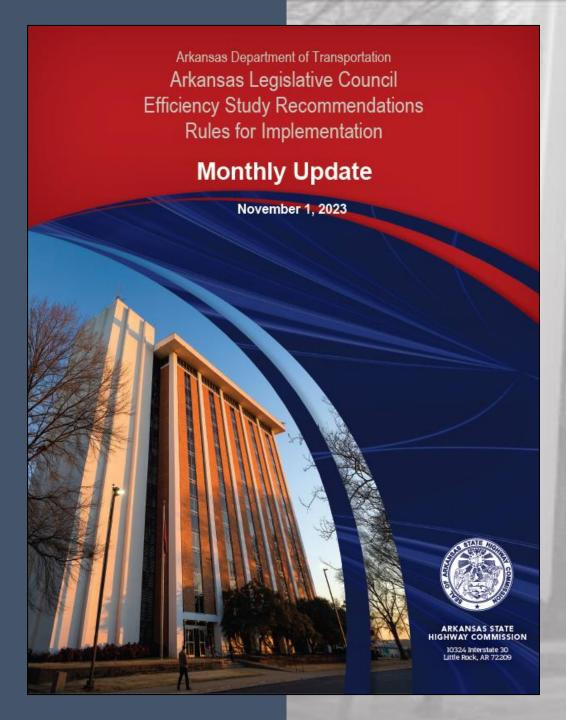


- √ Summary
- ✓ List of Projects
- ✓ Map
- ✓ Appendix
  - Act 416



September to November 2023
Efficiency Study Recommendations
Implementation Progress

Exhibit E



- ✓ Grouped by:
  - Category
  - Recommendation
  - Rules
  - Implementation Progress





Scan the QR Code to visit our customer service portal!






F.

# 2024 1<sup>st</sup> Quarter Highway Construction Projects \$10 Million or More

Exhibit F




- ✓ List of Projects Under Construction
  - 1. Sorted by Route
  - 2. Sorted by County
- ✓ Project Status Reports
- ✓ List of Projects that Changed
- ✓ List of Projects Scheduled
  - 1. Sorted by Route
  - 2. Sorted by County
- ✓ Project Maps
  - 1. Under Construction
  - 2. Scheduled
- ✓ Appendix
  - 1. ARDOT Administrative Contacts
  - 2. ARDOT District map & Contacts
  - 3. Act 1

# G. Act 789 Report Exhibit G

#### **2024** ACT 789 REPORT

TO THE GENERAL ASSEMBLY OF THE STATE OF ARKANSA (ACT 789 of 2019)

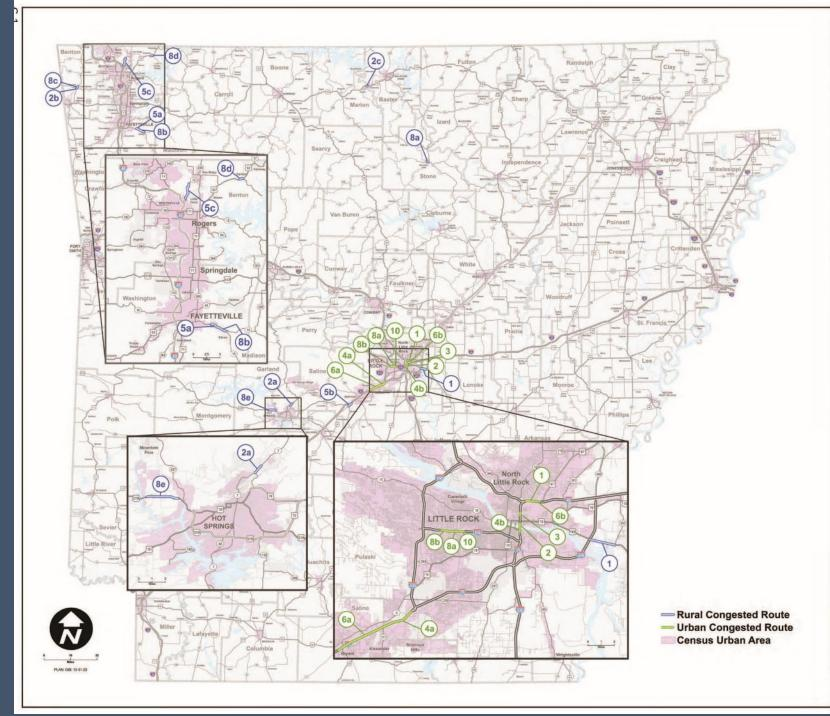


Arkans as Department of Transportation
10324 Interstate 30, Little Rock, Arkansas 72209
October 2023

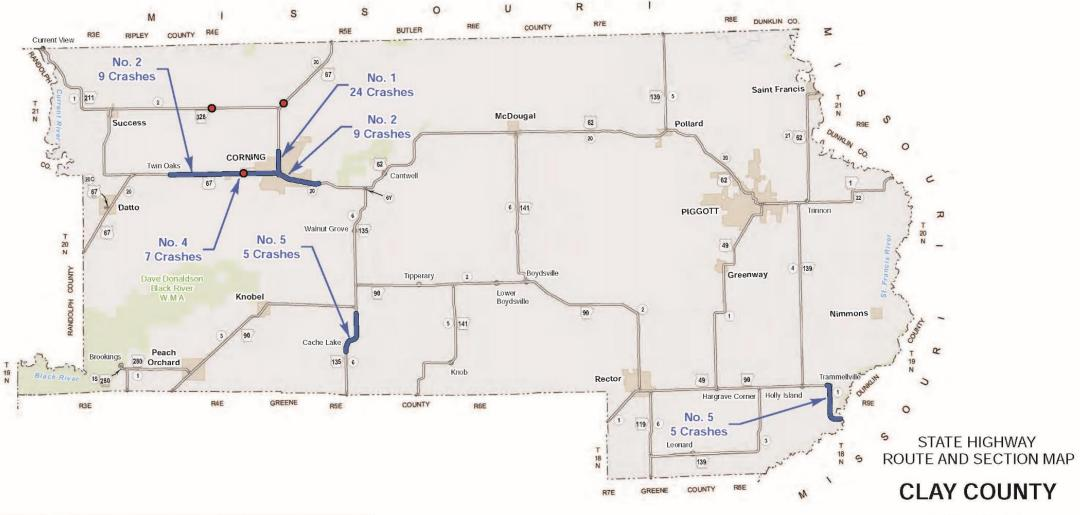
- ✓ Glossary
- ✓ 10 Most Congested Routes in Urban Areas
- ✓ 10 Most Congested Routes in Rural Areas
- ✓ Crash History Tables by County
  - 5 Locations Highest Number of Crashes
  - 5 Locations Highest Number of Fatal Crashes
- ✓ Expenditure of Highway Funds per Person
- ✓ State Highway Mileage per Congressional District
- ✓ Expenditure for Preservation per Congressional District
- ✓ Appendix A Act 789 of 2019
- ✓ Appendix B Arkansas Congressional Districts
- ✓ Appendix C Statewide Congested Routes Map
- ✓ Appendix D County Crash Maps

### Most Con gested Routes

s Defined By Act 789











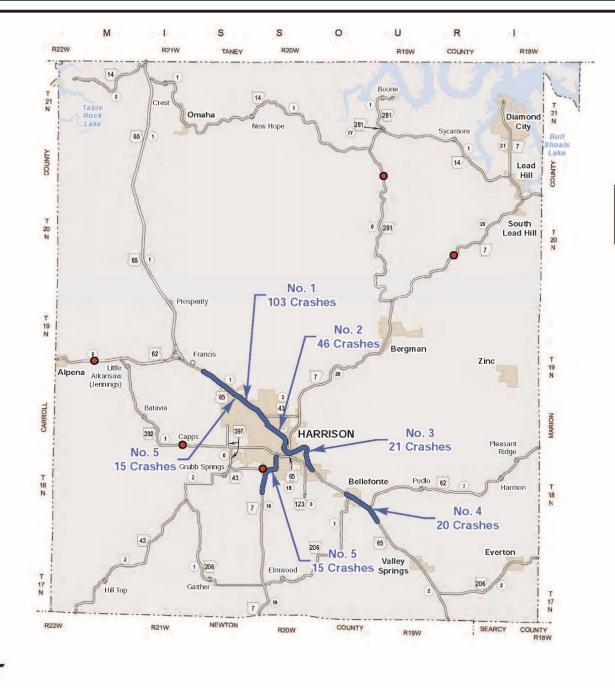


DISTRICT 10





Prepared By: PLAN: GIS: 8/22/2023



- Highway Segments with Highest Number of Crashes - 2022

• Fatal Crashes on the State Highway System - 2022

As Defined by Act 789 of 2019

STATE HIGHWAY
ROUTE AND SECTION MAP

#### **BOONE COUNTY**

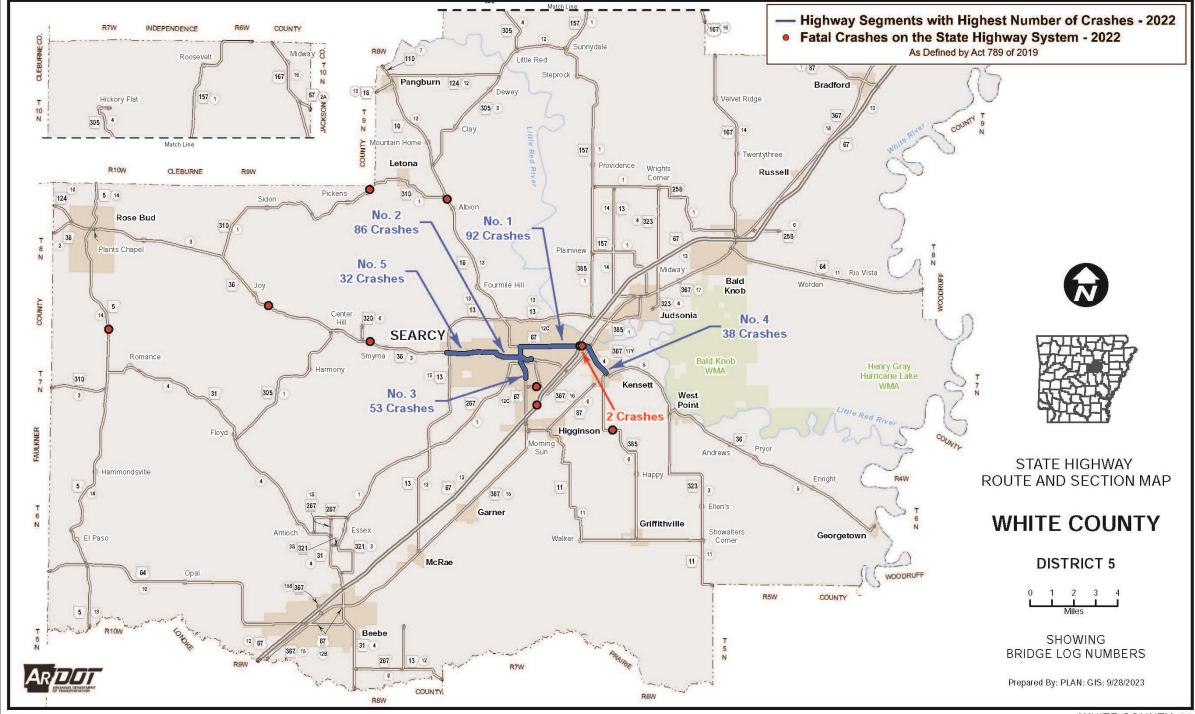


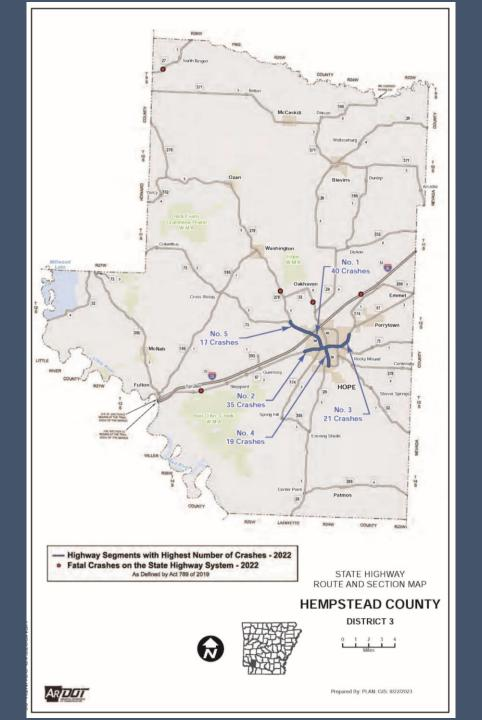


DISTRICT 9











## Highway Commission Review and Advisory Subcommittee of the Arkansas Legislative Council

Lorie H. Tudor, P.E.

Director

Arkansas Department of

Transportation

November 13, 2023